

### Welcome!

John Young Parkway (U.S. 17-92 / South Orange Blossom Trail)

at Pleasant Hill Road / South Hoagland Boulevard Intersection Improvements

## Community Event

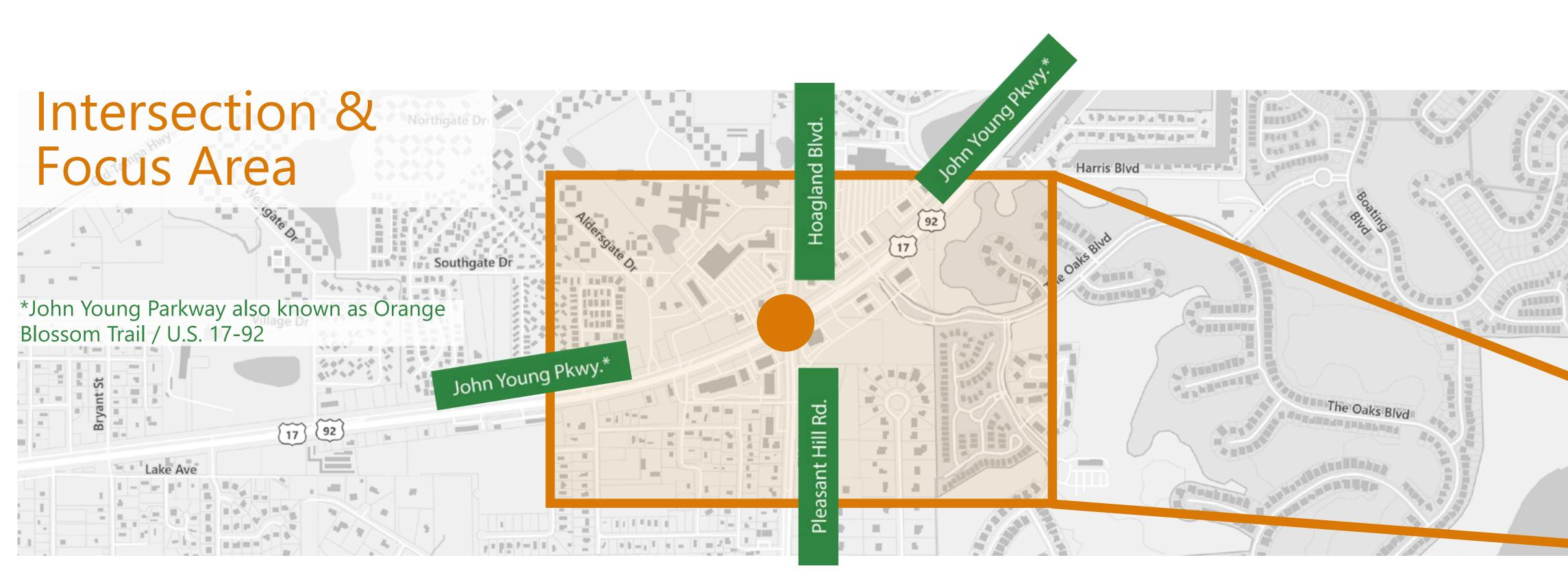
# ¡Bienvenido al evento comunitario!

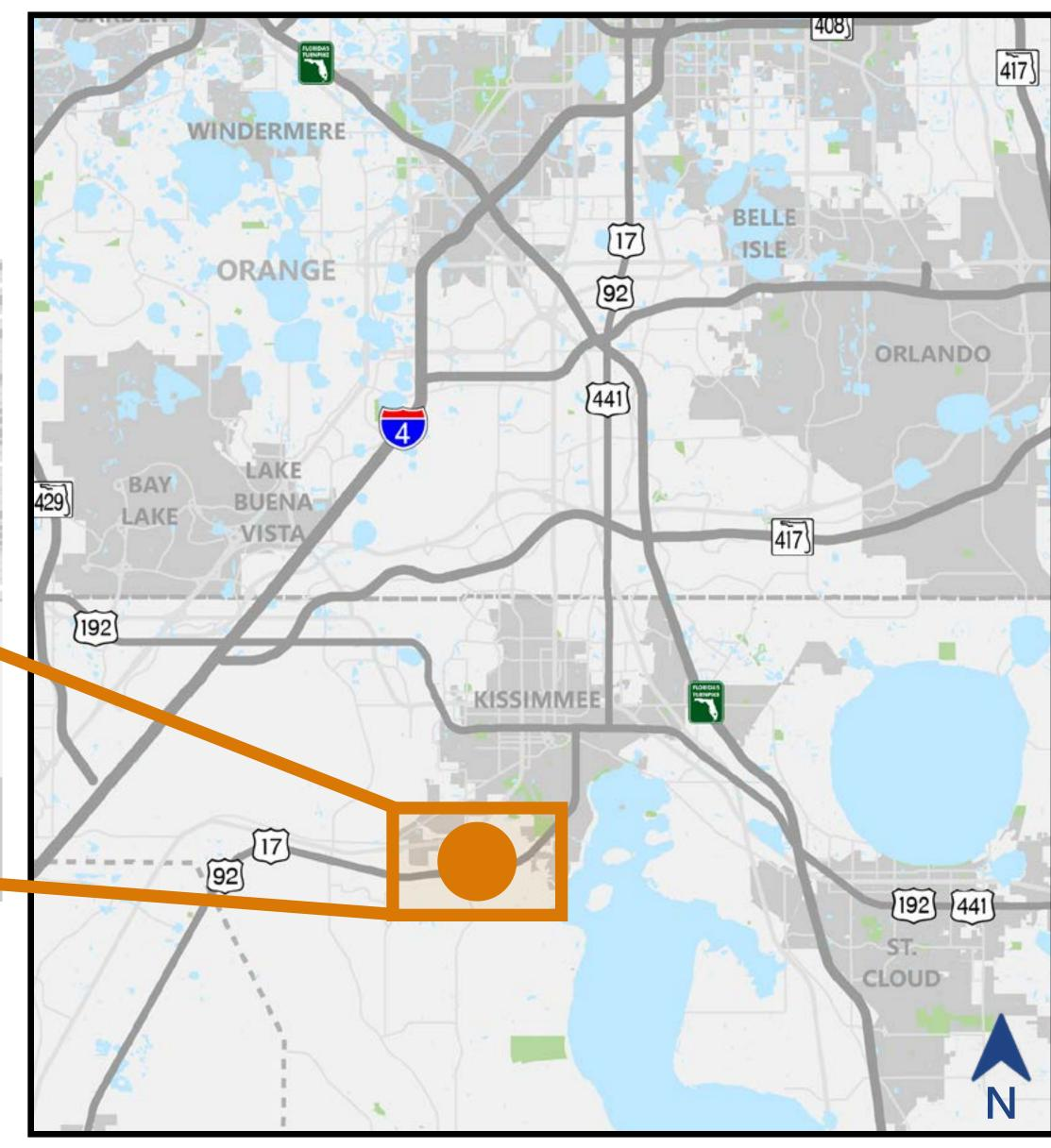
Mejoras de la intersección de John Young Parkway (U.S. 17-92 / South

Orange Blossom Trail) y Pleasant Hill Road / South Hoagland Boulevard

#### STUDY PURPOSE AND FOCUS AREA









**Facilities** 



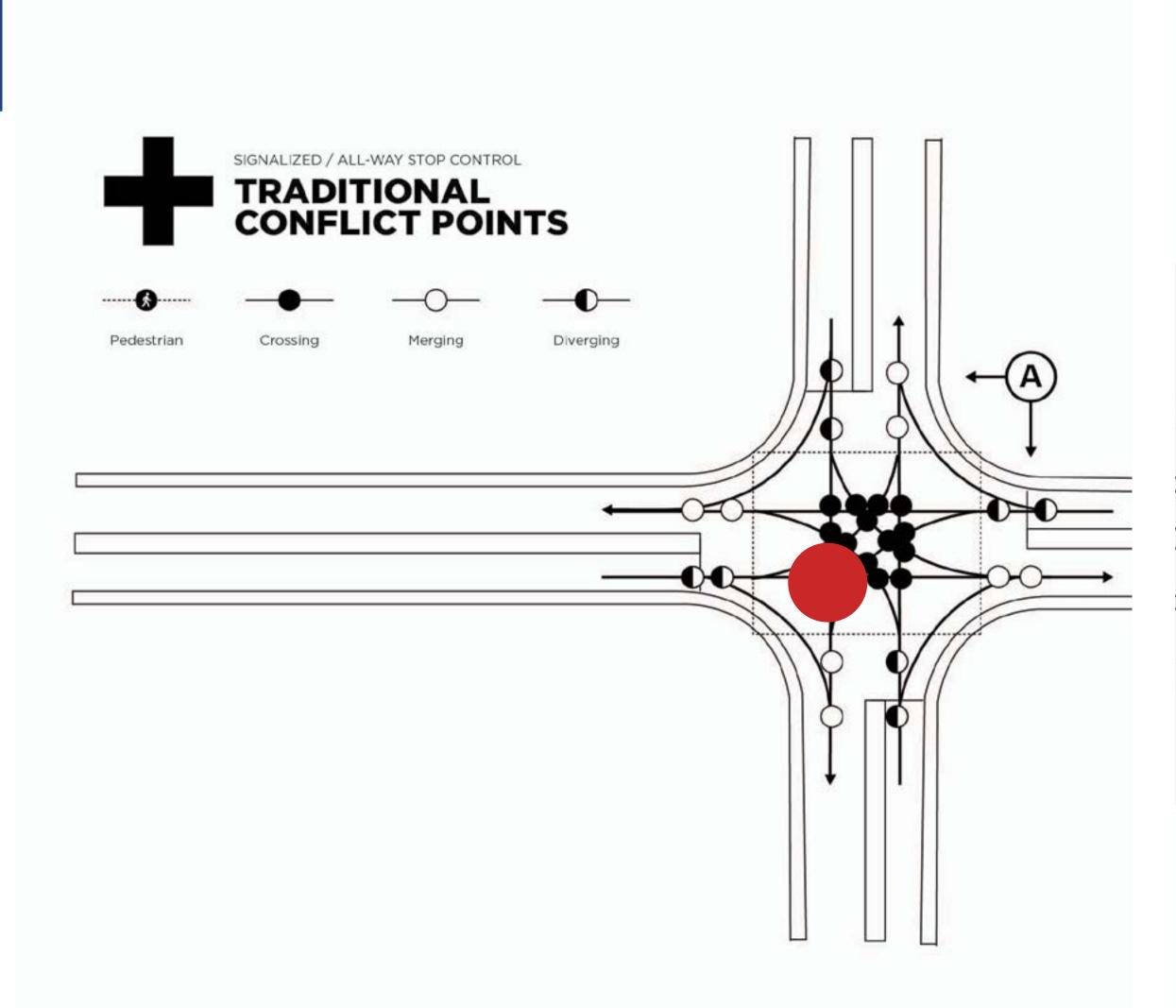


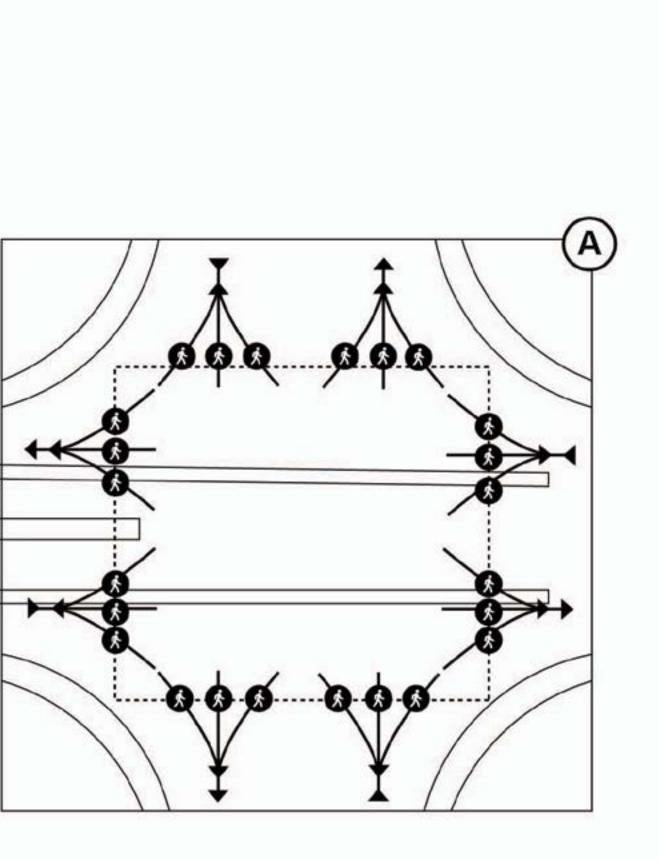


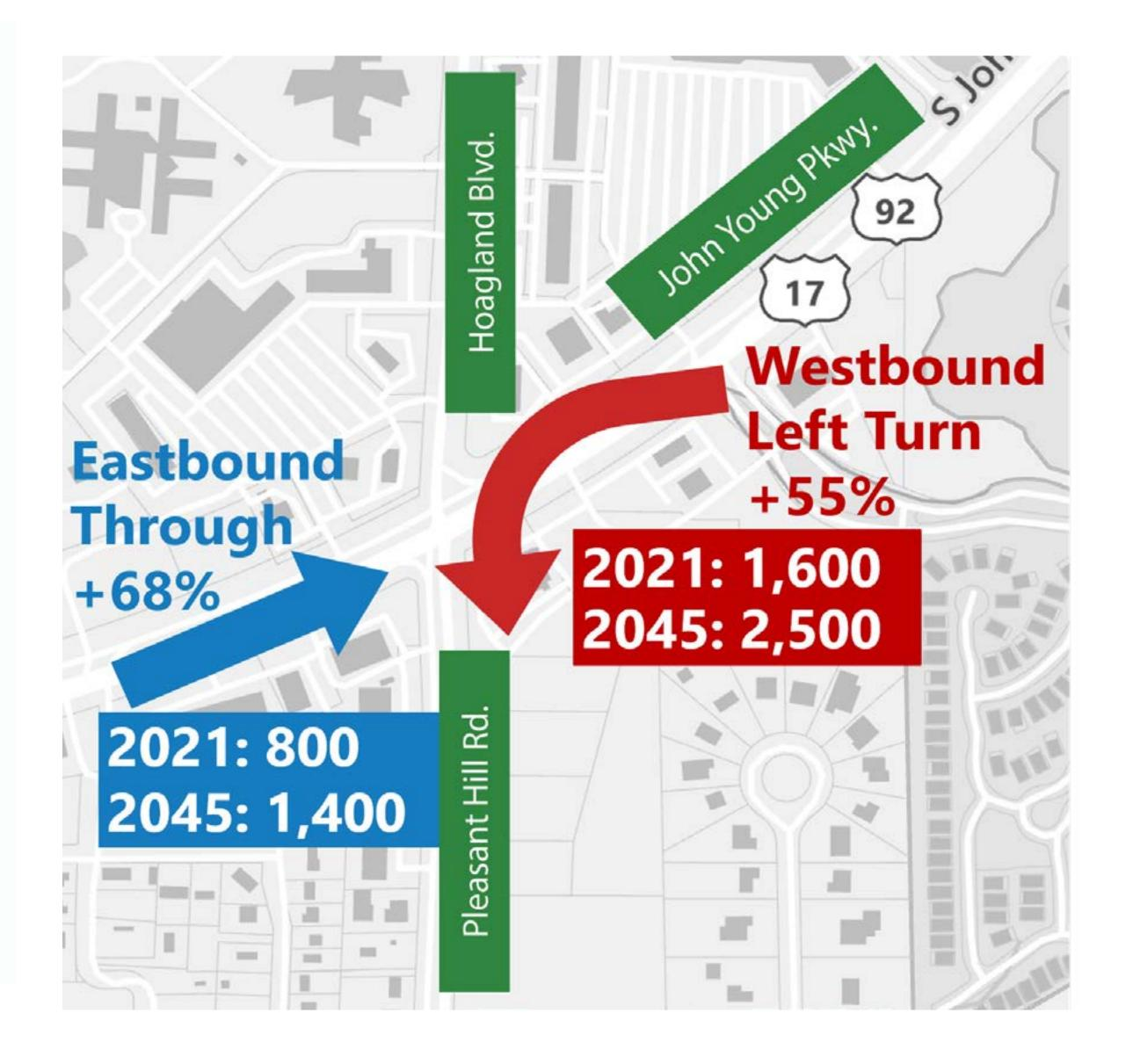


#### TRAFFIC AND SAFETY













Data indicates a need to address traffic congestion and speed differences between lanes and stopped vehicles to reduce crashes and crash severity.

#### ALTERNATIVE INTERSECTIONS

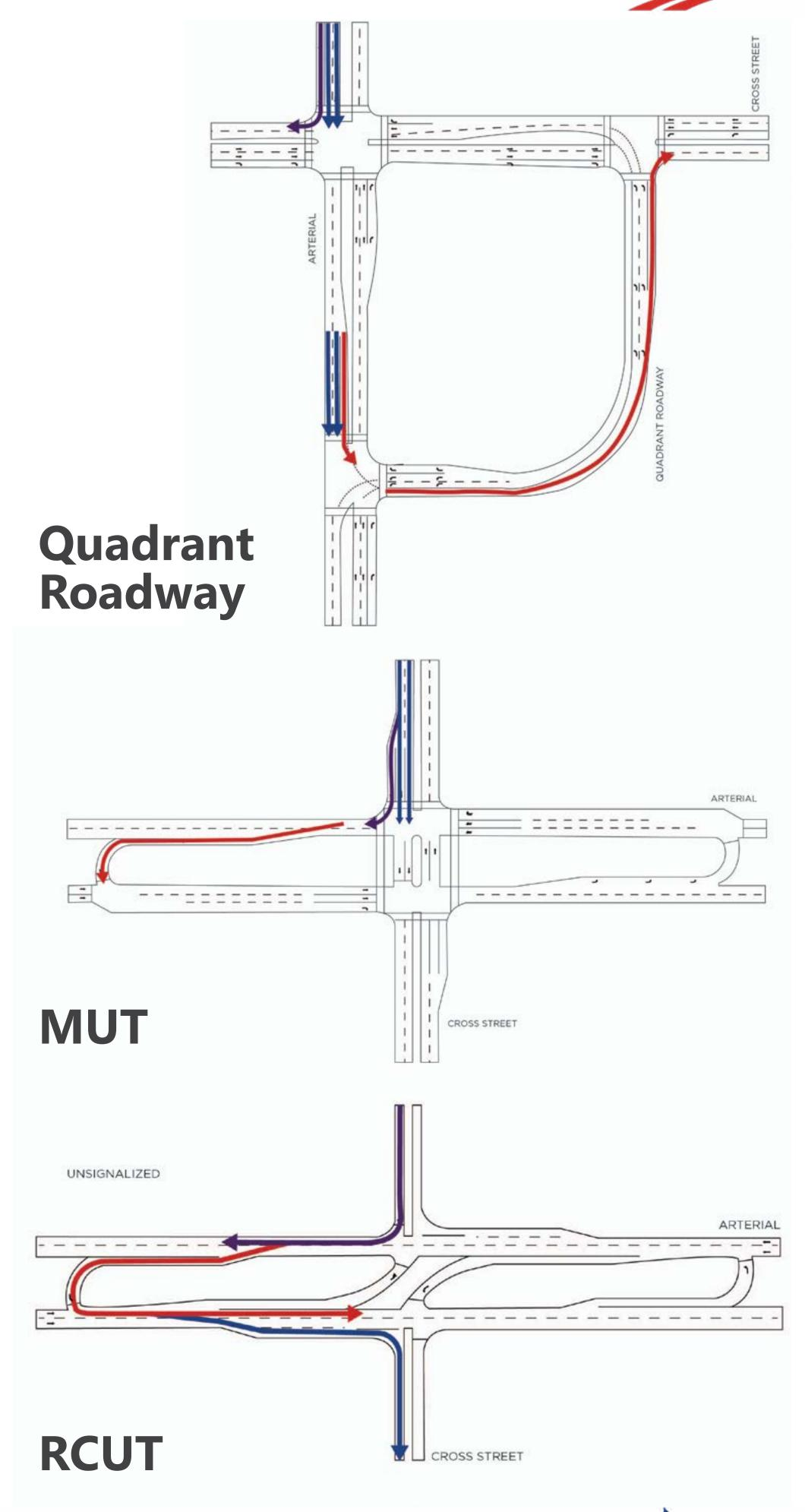


Movements are relocated to safer and easier to serve locations. This eliminates conflicts and allows for more green time for all users.

Alternative Intersections:

- Quadrant Roadway
- Movements Bypass Intersection
- Median U-Turn (MUT)
  - Left Turns Relocated
- Restricted Crossing U-Turn (RCUT)\*
- Left Turns Out and Straight movements relocated

\*An RCUT is in place today at The Oaks Entrance



#### QUADRANT ROAD



Both options of quadrant road provide direct access to:

- Pleasant Hill Road from The Oaks and John Young
   Parkway
- The Oaks from Pleasant
   Hill Road and John Young
   Parkway
- John Young Parkway from The Oaks and Pleasant Hill Road







#### EASTBOUND OVERPASS

FDOT

- The eastbound overpass relieves congestion along John Young Parkway
- Limits construction footprint
- Allows for access to local businesses



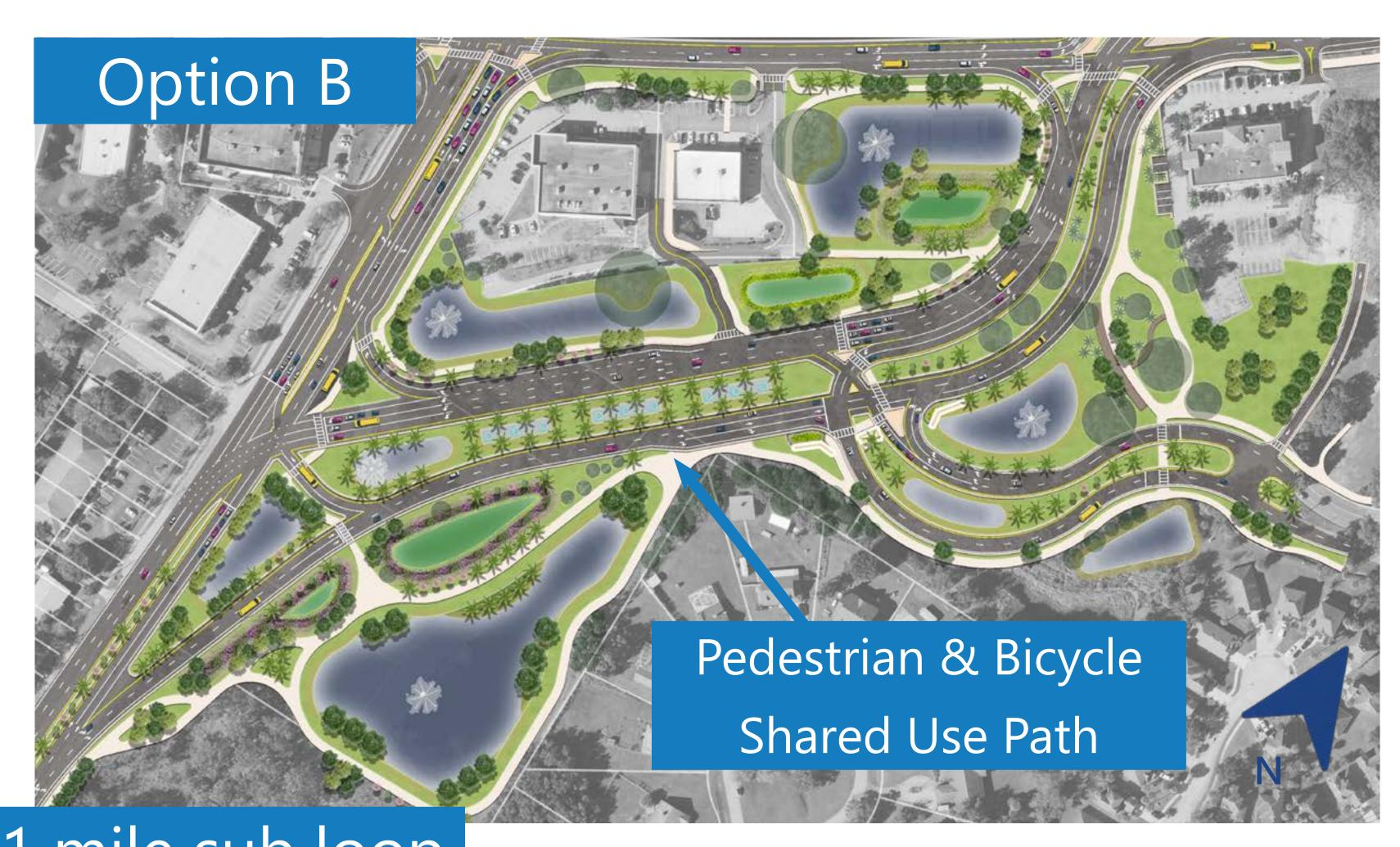




#### PEDESTRIAN AND BICYCLE FACILITIES





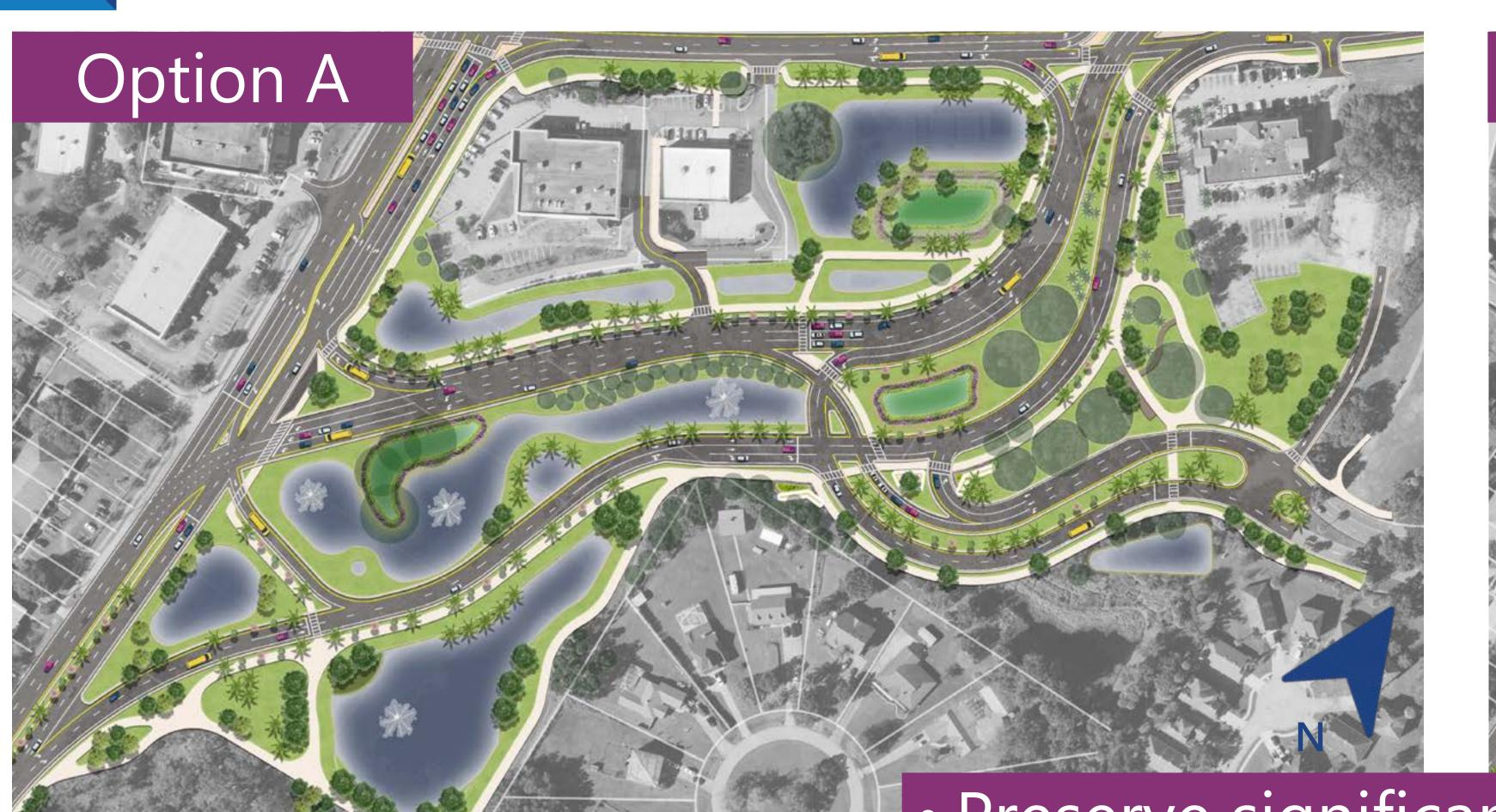






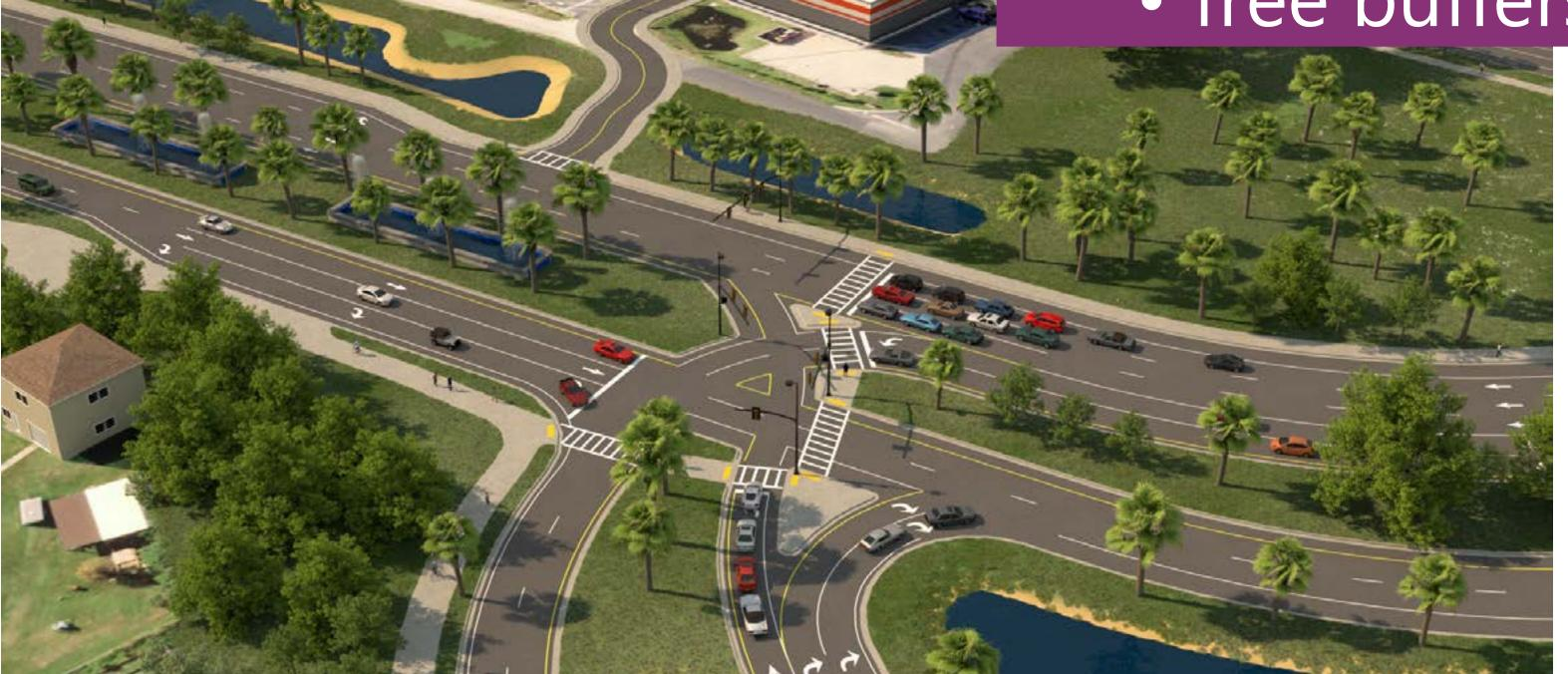
#### AESTHETIC ENHANCEMENTS













#### PLANT PALETTE










Cabbage / Sabal Palm



Flame Red Maple












Wax Myrtle

**Pond Cypress** 












Silver Saw Palmetto


Variegated Adam's Needle




















**Cord Grass** 

#### HARDSCAPE PALETTE














































#### QUAD ROAD OPTIONS SUMMARY

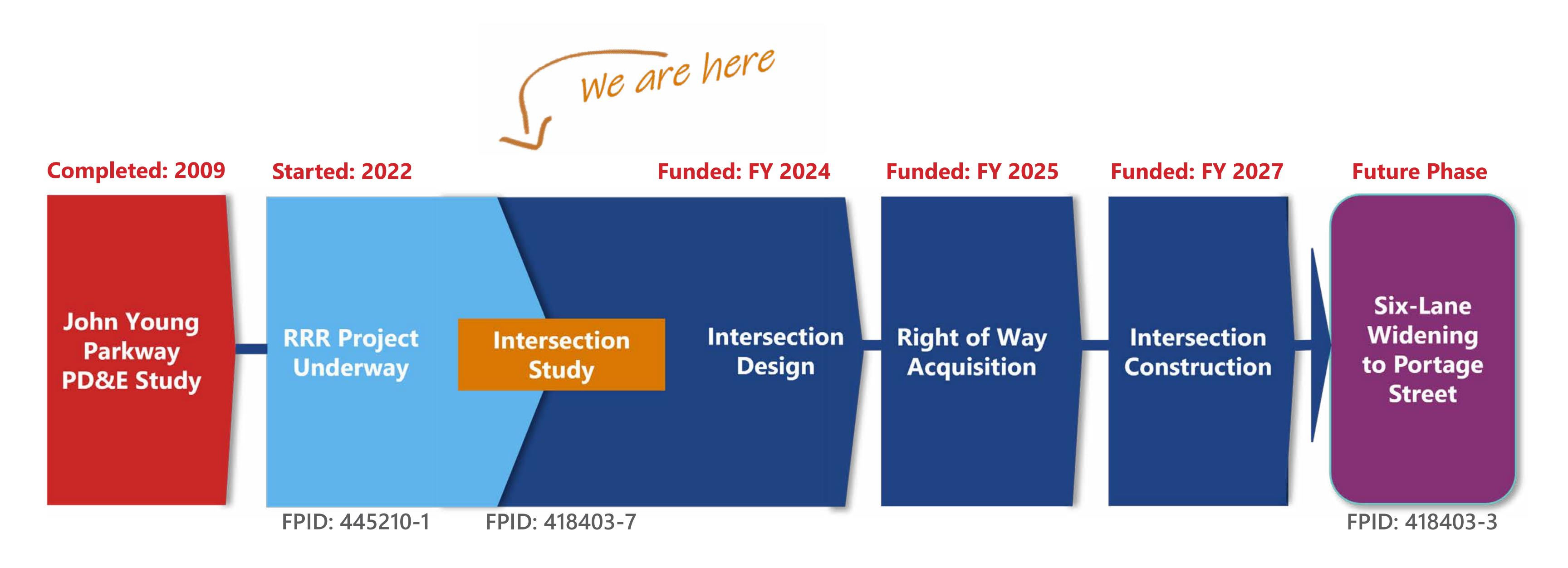




	Option A – "Park Median"	Option B – "Linear Median"
Both options meet the project goals		
Major roadway connections for John Young Parkway, the Oaks, and Pleasant Hill Road		
Move traffic using an Eastbound Overpass		
Stormwater managed with quad road		
Improved bicycle, pedestrian, and ADA facilities		
Require right of way acquisition		
Stormwater management in the median		
Wide space for landscaping between travel lanes		
Curvature in roadway assists in maintaining slower speeds		
Stormwater management on outside of roadway		
Clear roadway delineation along the median		
More simple, compact pedestrian crossing		

#### SCHEDULE







# Thank you! :Gracias!



Scan to learn more about this project!

Or visit the project website at: www.cflroads.com/project/418403-7