

S.R. 423 (John Young Parkway) from S.R. 50 to Shader Road

PUBLIC MEETING

Financial Project ID: 239496-3-52-01

January 16, 2018



The Florida Department of Transportation complies with various non-discrimination laws and regulations, including Title VI of the Civil Rights Act of 1964, and Title VIII of the Civil Rights Act of 1968, as amended.

Public participation is solicited without regard to race, color, national origin, age, sex, religion, disability or family status. Persons wishing to express their concerns relative to FDOT compliance with Title VI and/or Title VIII may do so by contacting:

DeLand Office
Florida Department of Transportation
District Five Title VI Coordinator
Jennifer Smith
719 South Woodland Boulevard
DeLand, Florida 32720
(386) 943-5367
jennifer.smith2@dot.state.fl.us

Tallahassee Office
Florida Department of Transportation
State Title VI Coordinator
Jacqueline Paramore
605 Suwannee Street, Mail Station 65
Tallahassee, Florida 32399-0450
(850) 414-4753
jacqueline.paramore@dot.state.fl.us



Project Limits

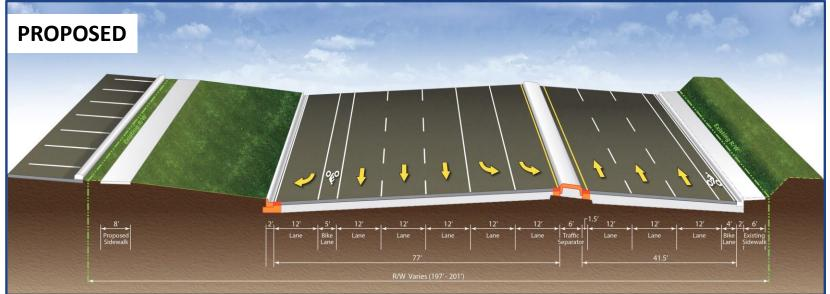


Improvements include:

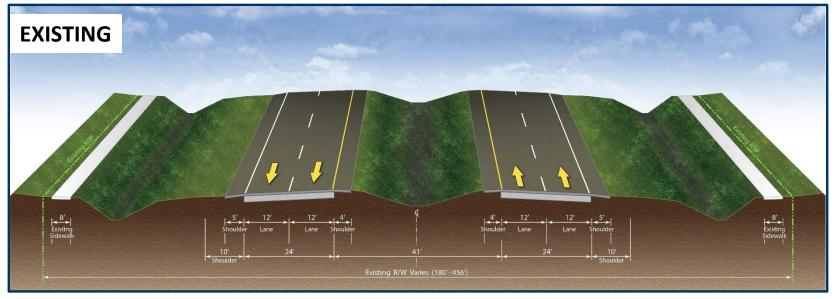
- Widen from 4 lanes to 6 lanes
- Milling and resurfacing
- Two new ponds
- Lighting upgrades
- Intelligent transportation system (ITS) improvements
- Sidewalk, curb and gutter, signal and drainage system improvements
- New signing and pavement markings

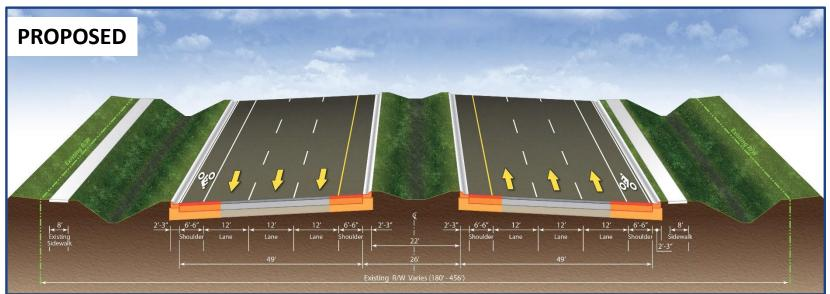
URBAN TYPICAL SECTION: West Colonial Drive to Technology Drive





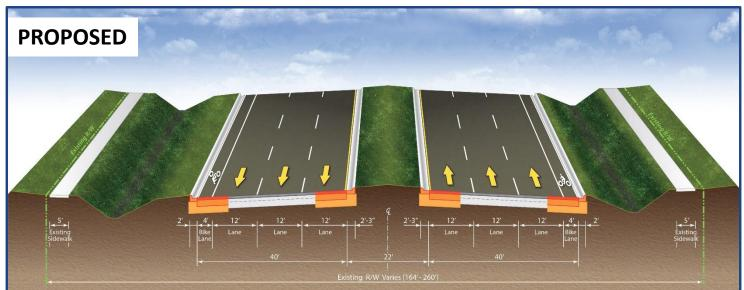
HIGH-SPEED URBAN TYPICAL SECTION: Technology Drive to Lynx Lane





URBAN TYPICAL SECTION: Lynx Lane to Shader Road





PROPOSED MEDIAN MODIFICATIONS

Location	Existing Openings	Proposed Change
Technology Drive	Full	Directional
800 feet south of WD Judge Drive (Frito Lay)	Full	Directional
Between WD Judge Drive & Princeton Street (about 700 feet north of WD Judge Drive)	Full	Closed
Between WD Judge Drive & Princeton Street (about 1,000 feet north of WD Judge Drive)	None	Directional
Between WD Judge Drive & Princeton Street (about 1,500 feet north of WD Judge Drive)	Full	Closed
North of Railroad Crossing	Full	Directional
400 feet south of Hazelhurst Avenue	None	Directional
Hazelhurst Avenue	Full	Closed

Project Schedule

- Start Date: January 8, 2018
- Estimated Completion: Spring 2020
- Construction Cost: \$28 million



Please fill out and place in comment form box

<u>or</u>

mail it in by February 6, 2018 to 420 W. Landstreet Road Orlando, FL 32824

You may also email questions and concerns to Public Information Coordinator, Shemir Wiles, at Shemir.Wiles@dot.state.fl.us.



Comment Sheet

State Road (SR) 423/John Young Parkway From SR 50 to Shader Road Orange County, Florida Financial Project ID No.: 239496-3-52-01 Public Information Meeting

Tuesday, January 16, 2018 - 5:30 p.m. – 7:30 p.m.
The American Legion Department of Florida
1912A Lee Road
Orlando, FL 32810

PLEASE PRINT CLEARLY ADDRESS: **EMAIL ADDRESS:** TELEPHONE / CELL NO.: COMMENTS:

PLEASE COMPLETE THE COMMENT SHEET DURING THE MEETING AND DROP OFF AT THE DOOR BEFORE YOU LEAVE OR TAKE THE COMMENT SHEET WTH YOU TO COMPLETE, FOLD, TAPE (DO NOT STAPLE), ADD FIRST CLASS POSTAGE AND MAIL NO LATER THAN FEBRUARY 6, 2018.

Visit <u>www.cflroads.com</u> for lane closure and project information.

- 1. Visit www.cflroads.com
- 2. Find Orange County under the 'Current Construction Projects' Tab
- 3. Click on the corresponding project number (239496-3)





Contact Information

For additional information, please contact:

Shemir Wiles

Public Information Coordinator

420 W. Landstreet Road

Orlando, FL 32824

Phone: 321-319-8130

Shemir.Wiles@dot.state.fl.us



Thank you for your attendance!

This PowerPoint presentation will begin again in a few moments