

S.R. A1A at S.R. 520 Intersection Improvements

Cocoa Beach, Brevard County

Financial Project ID No. (FPID): 430202-4-32-01

Public Information Meeting
May 22, 2018

Title VI



Public participation is solicited without regard to race, color, national origin, age, sex, religion, disability or family status. Persons wishing to express their concerns relative to FDOT compliance with Title VI may do so by contacting Jennifer Smith, FDOT District Five Title VI Coordinator, at Jennifer.Smith2@dot.state.fl.us.

Jennifer Smith

FDOT District Five Title VI Coordinator 719 South Woodland Boulevard DeLand, Florida 32720 386.943.5367 jennifer.smith2@dot.state.fl.us

Jacqueline Paramore

State Title VI Coordinator 605 Suwannee Street, Mail Station 65 Tallahassee, Florida 32399-0450 850.414.4753 jacqueline.paramore@dot.state.fl.us

 All inquiries or complaints will be handled according to FDOT procedure and in a prompt and courteous manner.

S.R. A1A at S.R. 520

Intersection Improvements



• The primary intent of the project is to improve the intersection for pedestrians and northbound left turning motorist by removing the free flow right turn lanes, realigning the east approach and extending the northbound dual left turn lanes at the intersection of S.R. A1A and S.R. 520.



Project History



- Developed from "Action A1A" Study
 - Initiated by Space Coast Transportation Planning Organization and Action Team
 - Addresses Multimodal Transportation along S.R. A1A
 - From the Pineda Causeway (S.R. 404) to S.R. 528 in Cape Canaveral
 - Implementation Prioritized by Stakeholders
 - Space Coast Transportation Planning Organization Priority Project
- Stakeholders
 - Cocoa Beach
 - Brevard County
 - Space Coast Transportation Planning Organization

Project Location

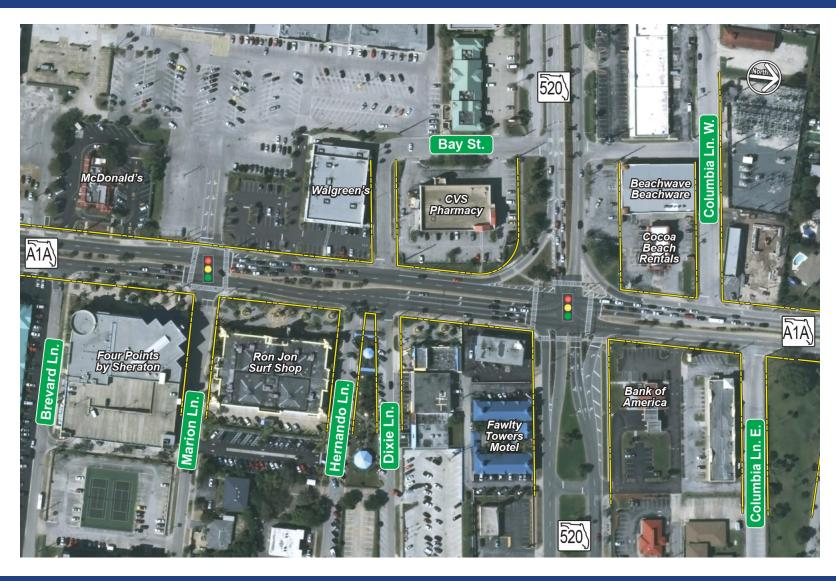


- Project Begins
 - Brevard Ln.
- Project Ends
 - Columbia Ln.



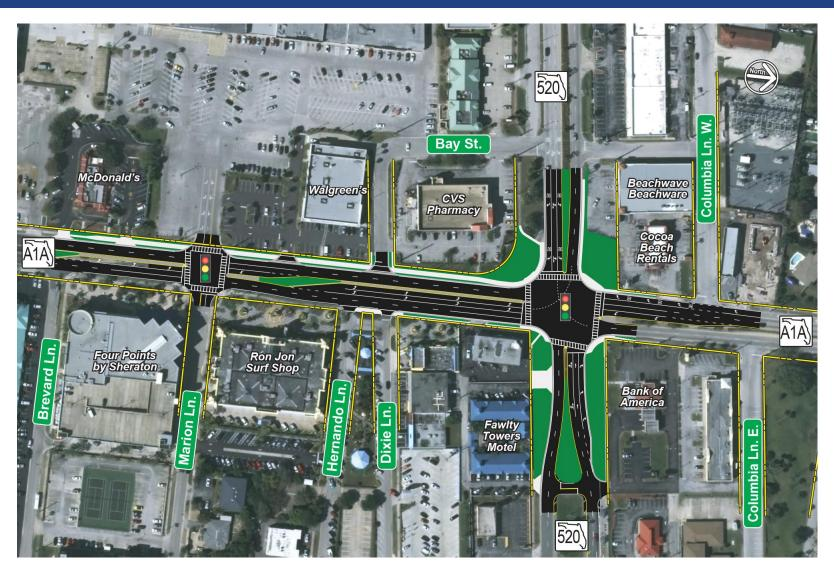
Existing



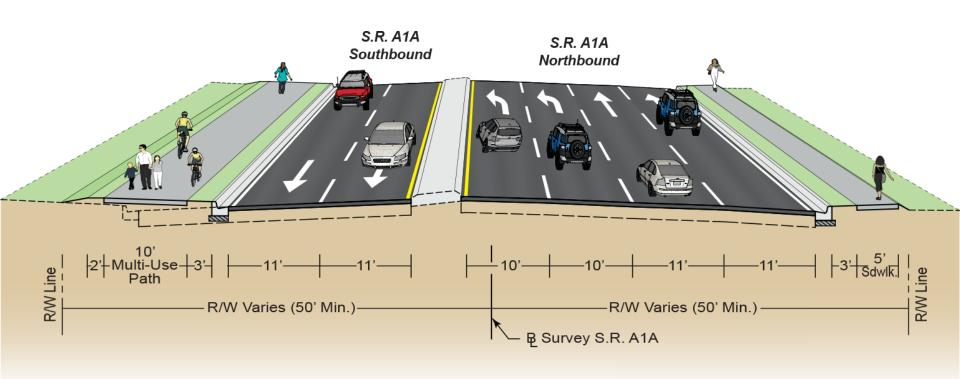


Proposed



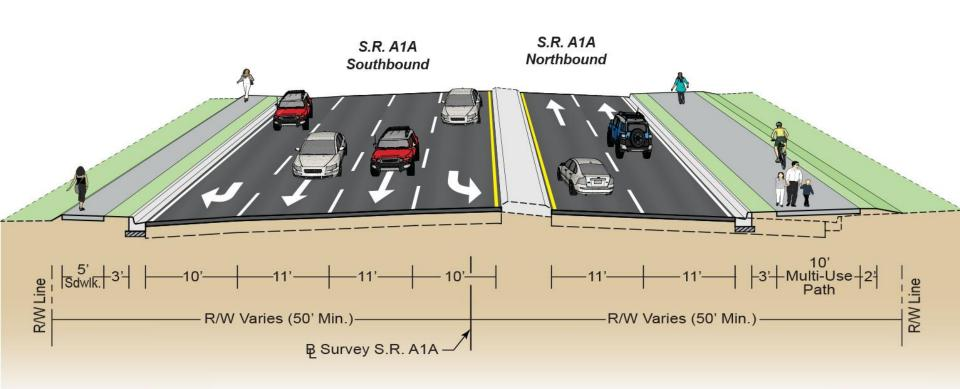






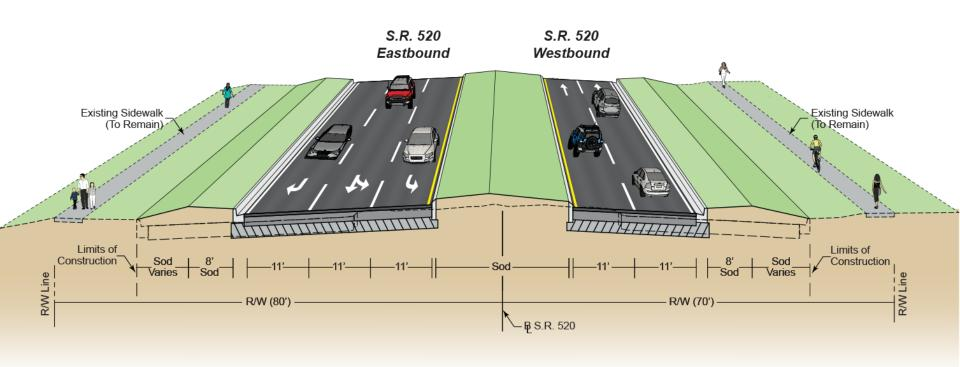
S.R. A1A Northbound Approaching S.R. 520





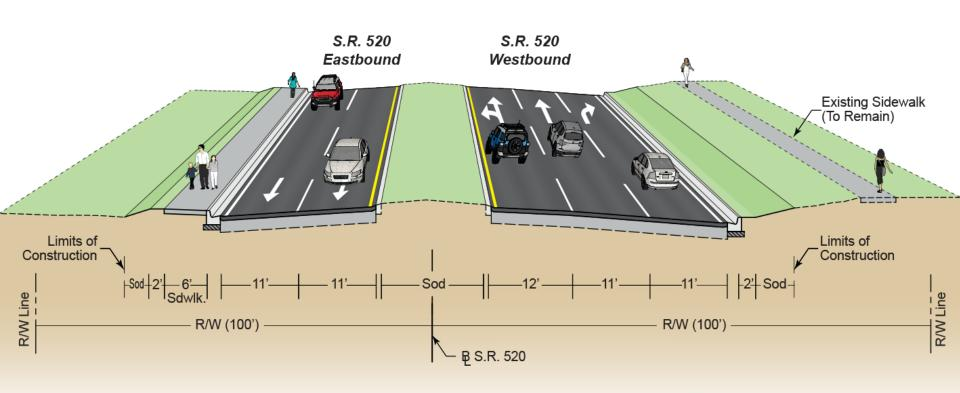
S.R. A1A Southbound Approaching S.R. 520





S.R. 520 Eastbound Approaching S.R. A1A





S.R. 520 Westbound Approaching S.R. A1A

Schedule and Budget



- Production Date (Design Complete):
 - Late Fall 2018
- Construction Start Date:
 - Spring 2019
- Estimated Construction Cost:
 - \$1.2 Million

^{*} Please note: This is a tentative schedule.

Comment Form



Please turn in the comment form tonight or

mail completed form by

June 4, 2018



Name

STATE ROAD A1A DESIGN PROJECT

Intersection Improvements at S.R. 520 from Brevard Lane to north of S.R. 520 in Brevard County

PUBLIC MEETING

Phone

Public Comment Form

Financial Project ID No. (FPID): 430202-4-52-01

Address		
City	State	Zip Code
E-mail		
Please use this comment form to express your opinions regarding the intersection improvements for the S.R. A1A at S.R. 520 intersection in Brevard County. You can leave your completed form in the comment box at this meeting, with a member of the project team today or mail it, postmarked by Monday, June 4, 2018, to the address below. All comments are part of the project record. Comments:		

Please mail comment form to:

Mr. Gene Varano FDOT Project Manager Florida Department of Transportation 719 S. Woodland Boulevard, MS 542 DeLand, Florida 32720 Telephone: (386) 943-5145 E-mail: gene.varano@dot.state.fl.us Tuesday, May 22, 2018 5-7 p.m. Cocoa Beach Country Club 5000 Tom Warriner Blvd., Cocoa Beach, FL 32931

For more information about the project, please contact Mr. Varano.

Thank you for your time!



For additional information, please contact:

Gene Varano

FDOT Project Manager FDOT District Five 719 S. Woodland Blvd., MS 542 DeLand, Florida 32720 386.943.5145 Gene.varano@dot.state.fl.us

Joe Keezel

Consultant Project Manager Dewberry 800 N. Magnolia Ave., Suite 1000 Orlando, Florida 32803 321.354.9762 jkeezel@dewberry.com