

U.S. 1 AT CANAL STREET From South of Smith Street To North of Julia Street

FPID 240992-5-52-01 Federal Aid No. 4857-046-P

Public Information Meeting January 27, 2011

Presented By:

Dennisse Zornan, Florida Department of Transportation



Title VI and Title VIII Compliance

This meeting is being held to afford all citizens the right to understand the project and comment on concerns to the Florida Department of Transportation. The meeting is being held to comply with Title VI of the Civil Rights Act of 1964, and Title VIII of the Civil Rights Act of 1968, as amended.

Public participation is solicited without regard to race, color, national origin, age, sex, religion, disability or family status. Persons wishing to express their concerns relative to FDOT compliance with Title VI and/or Title VIII may do so by contacting the FDOT, District Five, Title VI and VIII Coordinator Lorie Matthews, 719 South Woodland Boulevard, Deland, Florida 32720 or the Florida Equal Opportunity Office, 605 Suwannee Street, Room 260, Mail Station 65, Tallahassee, FL 32399-0450. All inquiries or complaints will be handled according to FDOT procedure and in an expeditious manner.



www.cflroads.com





Project Limits



U.S. 1 (South Dixie Freeway)

From South of Smith Street to North of Julia Street

Canal Street

From Dimmick
Street to Orange
Street



Purpose and Need

- Capacity Improvements at the intersection of U.S. 1 and Canal Street.
- Improve the existing drainage system to minimize the occurrence of flooding.
- Early stages of the Design Process. Only concepts are available now.



U.S. 1 & Canal Street Intersection

U.S. 1

- SB Right Turn Lane
- NB Dual Left Turn Lanes

Canal Street

WB Receiving Lane





U.S. 1 & Canal Street Intersection

Pedestrian Friendly Environment

- Wider Sidewalks at the Corners of the Intersection
- Upgrade Sidewalks to Meet Current Criteria per the Americans with Disabilities Act
- Improve Crosswalks
- New Pedestrian Signals

New Signal

- Installation of new Mast Arms
- Illuminated Overhead Street Signs
- Signalization Interconnect with Adjacent Signals



U.S. 1 & Canal Street Intersection

Improved Signing

Removal of both the NB and SB
 Cantilever Sign Structures



Replace with 'Trailblazer' Signs





U.S. 1 & Canal Street Intersection

Anticipated On-Street Parking Impacts

- Eight (8) Parking Spaces Between Dimmick
 Street and the Railroad Crossing
- Four (4) Parking Spaces Between U.S. 1 and Orange Street in the Eastbound Direction

Potential On-Street Parking Additions

 Four (4) – Parking Spaces Between U.S. 1 and Orange Street in the Westbound Direction





U.S. 1 & Lytle Avenue: Drainage

Drainage Modifications to Help Mitigate Flooding

- Raise the Grade of the Southbound Travel Lanes
- Raise the Grade of the Intersection at Lytle Avenue

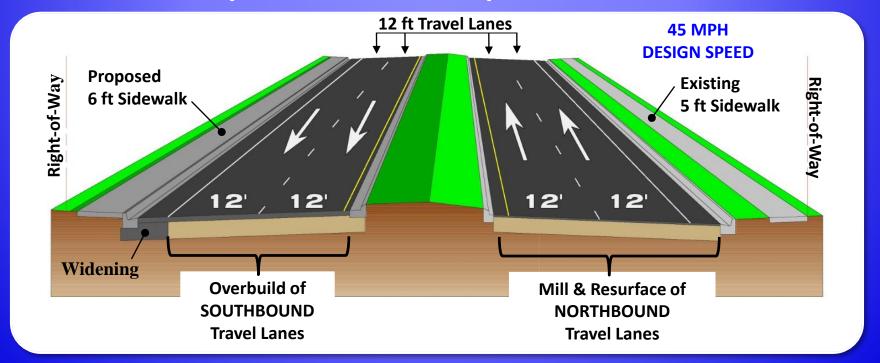




Typical Section for U.S. 1

Raise Southbound Travel Lanes by Overbuilding

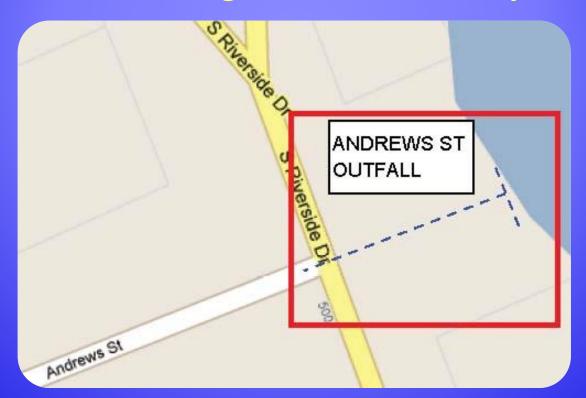
- Expedites Construction
- Minimal Impact to the Landscaped Medians





Other Drainage Improvements

Install a Flap-Gate at the Andrews Street Outfall on Riverside Drive to Minimize Flooding on U.S. 1 caused by Tidal Effects





Access Management

CURRENT ACCESS

- Existing Traffic Patterns will not be Impacted
- Existing Median Openings are Anticipated to be Maintained
- Three Driveways on the Florida East Coast Railroad Property are Proposed to be Closed
- All Other Existing Driveways Will Remain Open During and After Construction



Aesthetics

Aesthetic Treatments Requested by the City of New Smyrna Beach

- Gateway Features
- Streetscaping

Design & Construction of Aesthetic Features By FDOT

Funded by the City of New Smyrna Beach

An Agreement Must Be In Place by the Fall of 2011 for these Elements to be Included in the Project



New Smyrna Beach History

The Turnbull Colony of the late 1700's

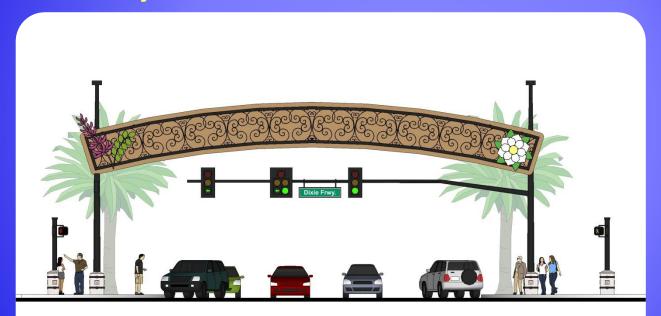






Aesthetics

Gateway Features - Canal Street East Side of U.S. 1



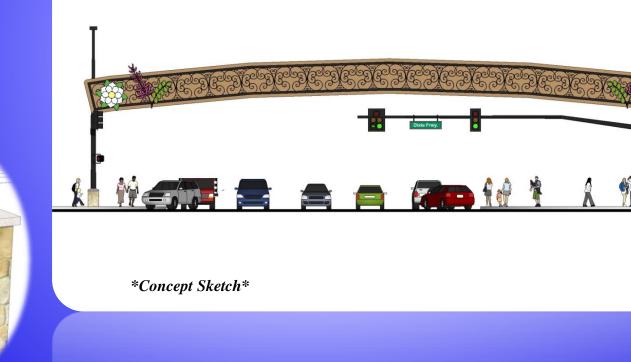
Concept Sketch





Aesthetics

Gateway Features - Canal Street West Side of U.S. 1





Aesthetics

Streetscaping

- Colored and Patterned Sidewalks and Crosswalks
- Raises Motorists Awareness of Pedestrians Crossing
- Provides a Cohesive Pedestrian Friendly Environment





Tentative Project Schedule / Cost

Current Schedule

Phase of Plans – Pre 30% Design
Design Initiated – October 2010
Letting Date – TBD
Construction Begin – TBD
Construction Complete - TBD

Estimated Project Costs

Design - \$1.1 Million
Right-of-Way - TBD
R/W Funding Year - Unfunded
Construction - TBD
Const. Funding Year - Unfunded

Next Public
Information Meeting
Summer 2011



Comment Card



Comment Sheet

S.R. 5 / U.S. 1 at Canal Street

From South of Smith Street to North of Julia Street Intersection Improvement Project Financial Project ID No. 240992-5-52-01

Public Information Meeting

Thursday, January 27, 2011, 5:30pm - 8:00pm (EST) New Smyrna Beach City Hall 210 Sams Avenue New Smyrna Beach, FL 32168

Name:(Please Print Clearly)	Date:
Address:	
E-mail address:Phone number:	
Comments:	

PLEASE COMPLETE THE COMMENT SHEET DURING THE MEETING. AND DROP OFF AT THE DOOR BEFORE YOU LEAVE \underline{OR} Take the comment sheet with you to complete. Fold, tape (do not staple), add first class postage and mail no later than rebruary 10, 2011.



Please Turn in the Comment Cards Tonight



Mail the completed card by February 10th



THANK YOU FOR ATTENDING!

For additional information, please contact:

Rhet Schmidt, P.E.

Metric Engineering, Inc. Phone: (407) 644 -1898 rschmidt@metriceng.com

Dennisse Zornan

Florida Department of Transportation Phone: (386) 943 -5184 dennisse.zornan@dot.state.fl.us

FOR ADDITIONAL INFORMATION ABOUT OTHER FDOT PROJECTS

http://www.cflroads.com