

SR 500 (US 192/441)

Aeronautical Drive to Budinger Avenue

Osceola County, Florida

Financial Management No.

FM 239682-1-52-01

Public Meeting - January 13, 2015

Presented by:

Storm Kazmierczak, P.E.

Florida Department of Transportation



Purpose of the Public Meeting

 To allow persons the opportunity to express their views relative to the proposed corridor improvements.

We encourage you to learn more about the project by reviewing maps, drawings, and other pertinent information developed by FDOT. Representatives from the project team are available to address any questions, comments, or concerns.



Civil Rights Statement

- The Florida Department of Transportation complies with various non-discrimination laws and regulations, including Title VI of the Civil Rights Act of 1964.
- Public participation is solicited without regard to race, color, national origin, age, sex, religion, disability or family status.
- Persons wishing to express their concerns relative to FDOT compliance with Title VI may do so by contacting either:

Florida Department of Transportation

<u>District Five</u>

Jennifer Smith

District Five Title VI Coordinator 719 South Woodland Boulevard Deland, Florida 32720 386-943-5367 Jennifer.smith2@dot.state.fl.us Florida Department of Transportation

<u>Tallahassee Office</u>

Jacqueline Paramore

State Title VI Coordinator 605 Suwannee Street, Mail Station 65 Tallahassee, FL 32399-0450 850-414-4753

Jacqueline.paramore@dot.state.fl.us



Project History



- PD&E Study from Aeronautical Drive to Holopaw Road (US 441)
- Public Private Partnership
 - Harmony Development Company
 - Florida Department of Transportation
 - Osceola County
- Approved by Federal Highway
 Administration June 2008







 Preferred alternative recommended is a six lane high speed urban roadway. Design is nearly complete.



Project Location








Proposed Typical Section

- 6 Lane High Speed Urban
 - Curbed Inside and Outside Shoulders

11.5 foot travel lanes



6.5/11.5, 11.5, 11.5 30 11.5, 11.5 6.5 30 ft median

6.5 foot shoulder/bike lane

Design Speed = 45-50 mph



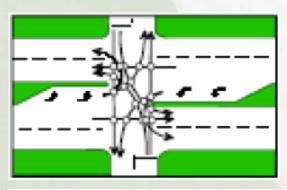
Access Classification/Modifications

Access Classification

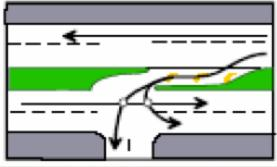
- Access Classification Class 5
- Full Median Opening spacing 2,640-ft minimum
- Directional Median Opening 660-ft minimum
- Maintain openings designed during PD&E to limit the number of conflicts along the roadway

Median Modifications

- Broadview Drive
- Parkway Commercial Center
- Emerald Drive
- Simmons Road
- Ames Haven Road
- St. Cloud Village Court
- Henry C. Yates Boulevard
- Home Depot
- Wal-Mart
- Blockbuster Shopping Plaza
- Westgate Shopping Center
- Arizona Avenue.



Full Median Opening (18 Major Conflicts)



Opening
(2 Major Conflicts)



Intersection Improvements

Sidestreet Turn Lane Improvements

Partin Settlement Road:

Old Canoe Creek Road:

Improvements within
Right-of-Way will be
designed and constructed
with this project

Traffic Signals

- Existing & Proposed
 - Academy Drive
 - Partin Settlement Road
 - Turnpike Off-Ramp
 - Commerce Center Drive
 - Old Canoe Creek Road

- Neptune Road
- Westgate Shopping Center
- Budinger Ave.



Preferred Pond Locations

Pond 1

Pond Size - 2.73 AC





Preferred Pond Locations







Preferred Pond Locations

Pond 3 Pond Size – 4.41 AC Pond Size – 4.65 AC

Pond 4





Project Schedule



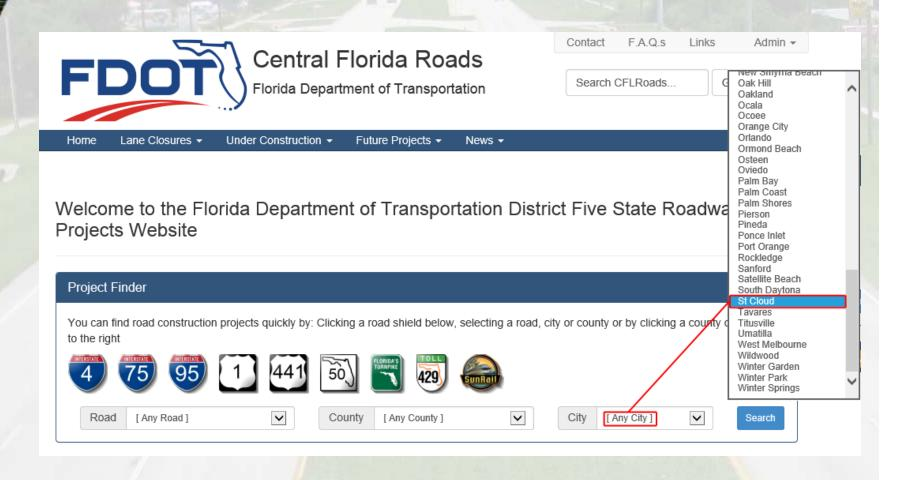
- Design Initiated January 2009
- Design Complete April 2015
- Right-of-Way Acquisition Complete
- Construction –2015 \$32 million



Project Information

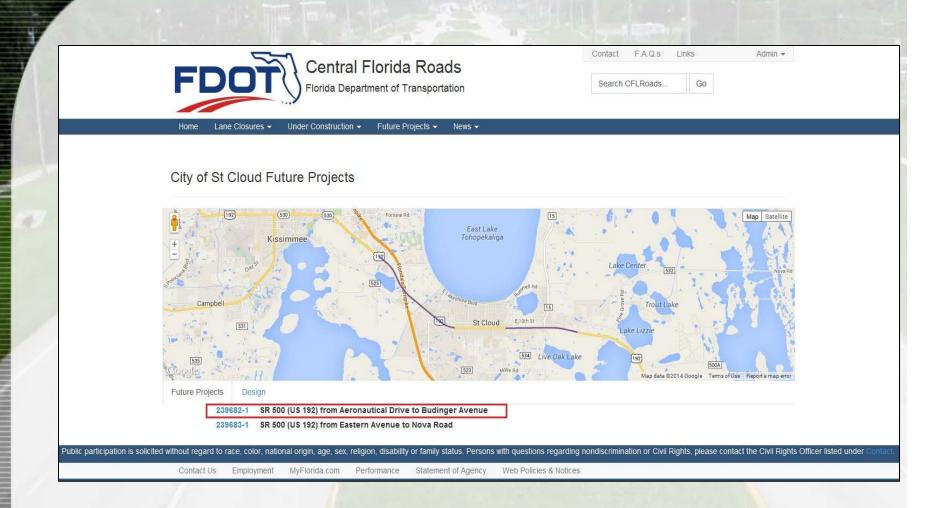


WWW.CFLROADS.COM





Project Information









ontact F.A.Q.s Links Admin

Search CFLRoads...

Go

Home Lane Closures ▼ Under Construction ▼ Future Projects ▼ News ▼

239682-1 SR 500 (US 192) from Aeronautical Drive to Budinger Avenue



About

This project pertains to the widening of SR 500 (US 192) from a 4-lane to a 6-lane roadway facility, drainage improvements, bike lanes, and sidewalks on both sides of the roadway.

Project Details

Phase: Design
Work Type:Widening
Length: 3.97Mi
City: St Cloud
County: Osceola
Road: US 192

Letting: 6/17/2015

Estimated Costs

Construction:\$32.0 Million

Contact Information

Project Storm Kazmierczak Manager: (386) 943-5346

storm.kazmierczak@dot.state.fl.us

Ask a Question

Design Stante

Firm:



How Can You Comment

- Fill out a Comment Form and drop it in the Comment Box.
- Take a Comment Form with you and mail it to the address shown on the Comment Form.
- E-mail your comments to Storm.Kazmierczak@dot.state.fl.us
- Use the "Submit Comments and Questions" link on the CFLROADS project page.



Contacts



Storm Kazmierczak, P.E.

Project Manager

Florida Department of Transportation, District 5

719 S. Woodland Boulevard

DeLand, FL 32720

Tel: 386-943-5346

email: Storm.Kazmierczak@dot.state.fl.us



Joseph O. Keezel, P.E.

Stantec, Roadway Engineer of Record 11315 Corporate Boulevard, Suite 105

Orlando, FL 32817 Tel: 407-823-8966

email: joe.keezel@stantec.com

