



# North Lake Trail Phase 3 Corridor Planning Study

FPID No. 441626-1

Project Visioning Team Meeting No. 1 | May 2018

### Title VI Compliance



Public participation in this meeting is solicited without regard to race, color, national origin, age, sex, religion, disability or family status. Persons wishing to express their concerns relative to FDOT compliance with Title VI may do so by contacting:

### **Jennifer Smith**

FDOT District Five Title VI Coordinator 719 South Woodland Boulevard DeLand, FL 32720 (386) 943-5367 jennifer.smith2@dot.state.fl.us

### **Jacqueline Paramore**

State Title VI Coordinator
605 Suwannee Street, Mail Station 65
Tallahassee, FL 32399-0450
(850) 414-4753
jacqueline@paramore@dot.state.fl.us

All inquiries or complaints will be handled according to FDOT procedure and in a prompt and courteous manner.

# **Meeting Agenda**



Introductions

Background and Project Goals

O3 Project Approach / Schedule

O4 Existing Conditions

05 Project Branding



### **Project Visioning Team (PVT) Overview**



### PVT Responsibilities:

- Three (3) meetings at key project milestones
- Identifying additional stakeholders needing engagement
- Provide input on planning and concept development process
- Recommend alternatives to be advanced for further study
- Share local knowledge and history












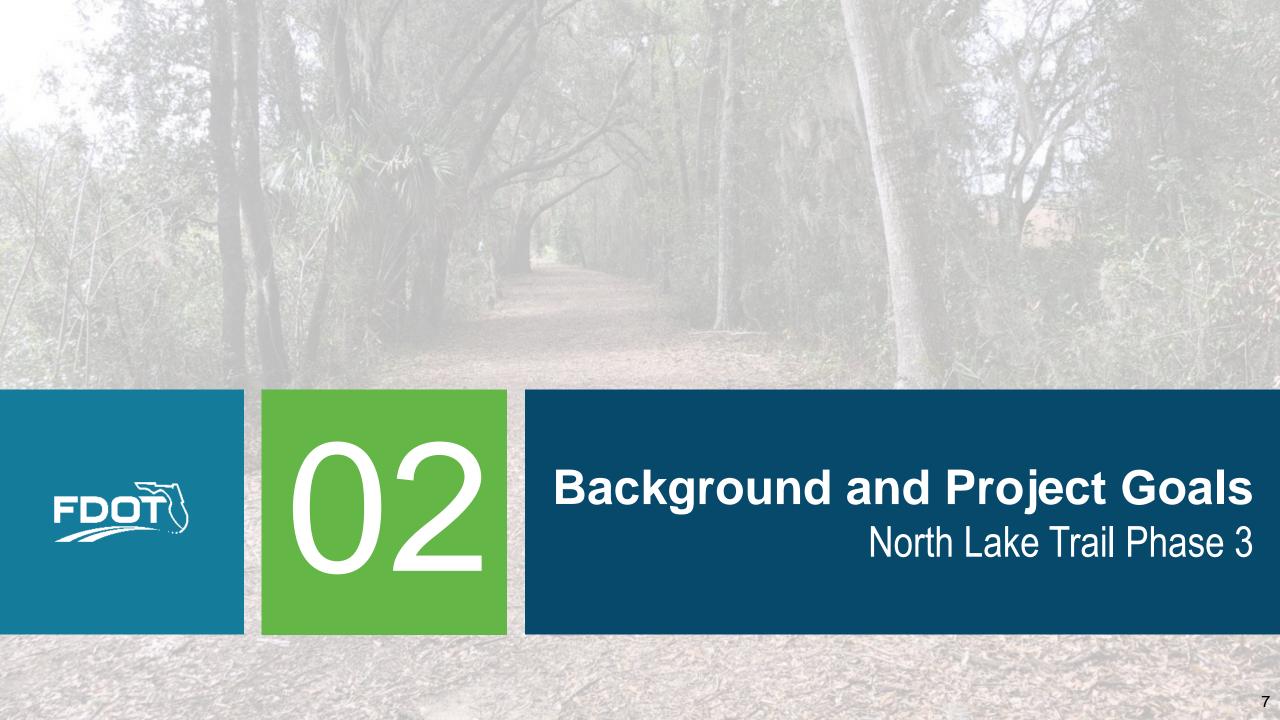
### **Shared Use Paths**





"Shared use paths are paved facilities physically separated from motorized vehicular traffic by an open space or barrier and are either within the highway right of way or an independent right of way. Shared use paths are used by bicyclists, pedestrians, skaters, runners and others."

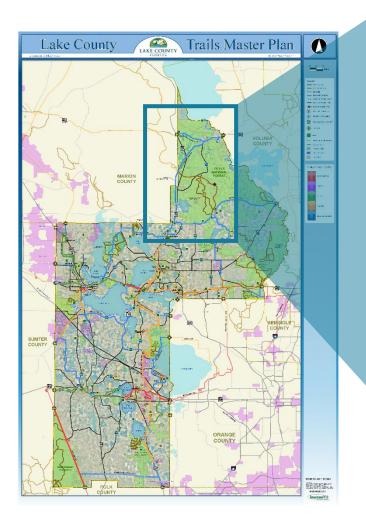
FDOT Design Manual 2018 – Section 224



# Background



Lake County Trails Master Plan





### **Study Area**



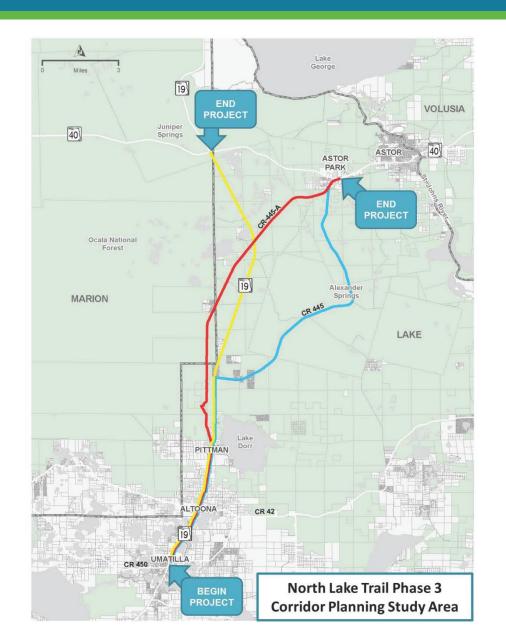
• C.R. 450 to S.R. 40

• 19 Miles

• Umatilla, Altoona, Pittman

Rural Communities

Ocala National Forest



### **Project Goals**




 Determine best way to meet current and future needs of users

Establish a long-term plan to guide corridor evolution

 Balance land use and transportation planning effectively







03

Project Approach / Schedule
North Lake Trail Phase 3

### **Project Approach / Schedule**





- √ Transportation Characteristics
- √ Community Characteristics
  - ✓ Safety Assessment
  - ✓ Issues and Constraints

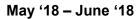


**PVT MEETING NO. 1** 

✓ Review Existing Conditions



EXISTING CONDITIONS
TECHNICAL MEMORANDUM





Define Purpose & Need

**DEFINE PURPOSE** 

**DEFINE NEED** 



June '18 - Oct '18



Alternatives Development



Oct '18 - Jan '19



Alternatives Analysis & Evaluation



Jan '19 - March '19



Corridor Concept Plan



#### **ALTERNATIVES**

#### **BRAINSTORMING**

- ✓ Initial / Viable Alternatives
- ✓ Preliminary Engineering / Environmental / Costs



Assessment

#### **PVT MEETING NO. 2**

- ✓ Input on Proposed Alternatives
  - ✓ Review Evaluation Matrix

#### **PUBLIC WORKSHOP**

- ✓ Existing & Future Conditions
  - √ Viable Alternatives



#### **FINALIZE ALTERNATIVES**

✓ Interdepartmental Coordination



IDENTIFY ALTERNATIVE(S)

FOR ADVANCEMENT



**PVT MEETING NO. 3** 

✓ Identify Viable Strategies



IMPLEMENTATION





**FINAL DEVELOPMENT** 

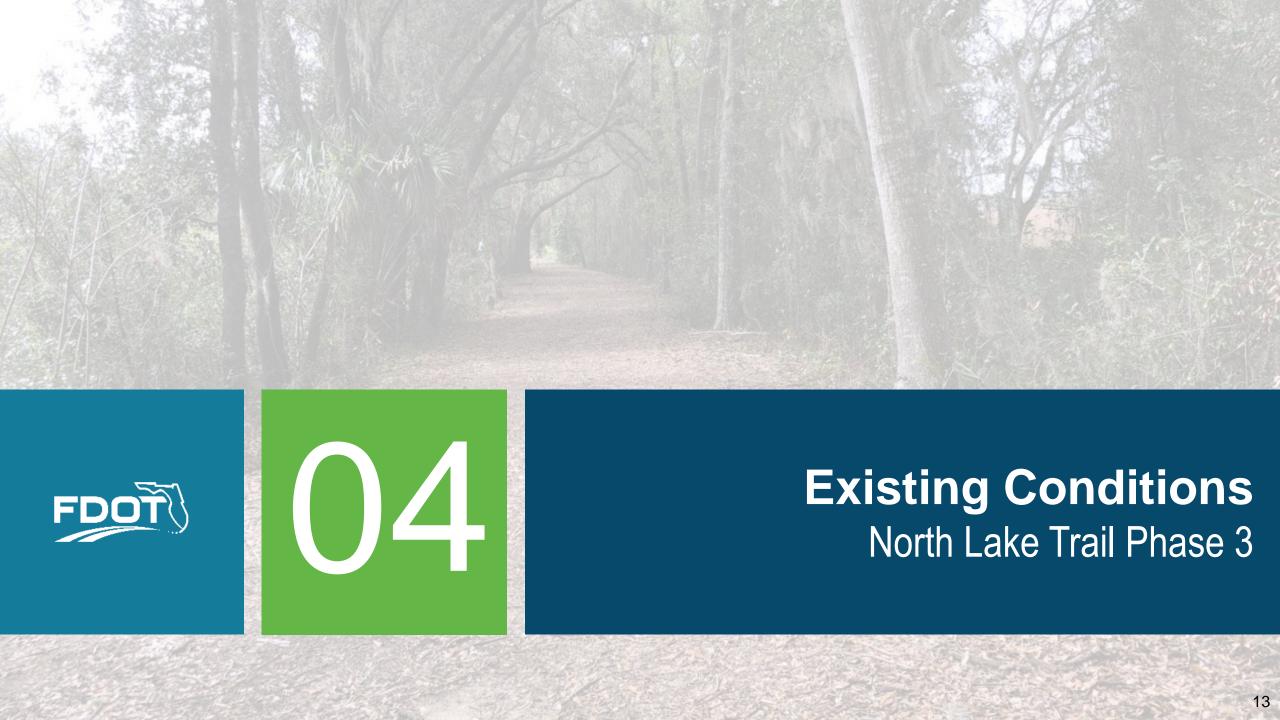
**PLAN** 



**MPO / TPO PRESENTATIONS** 



NEXT PHASE SCOPE
DEVELOPMENT









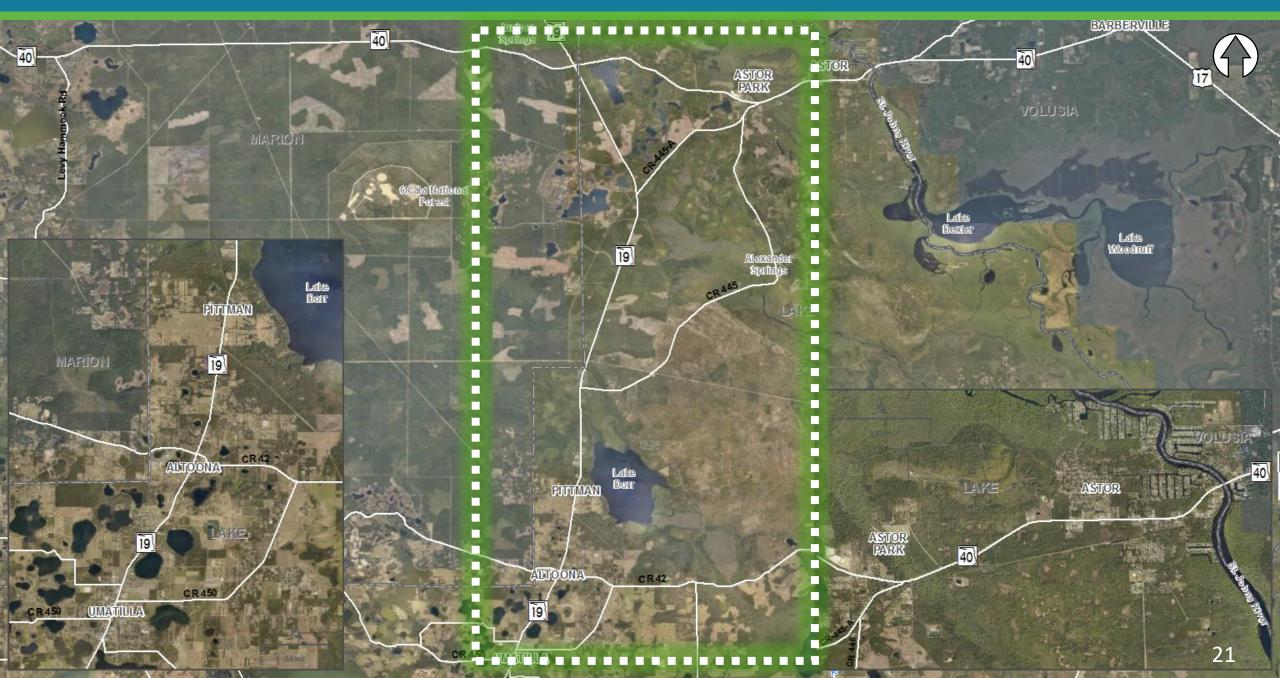


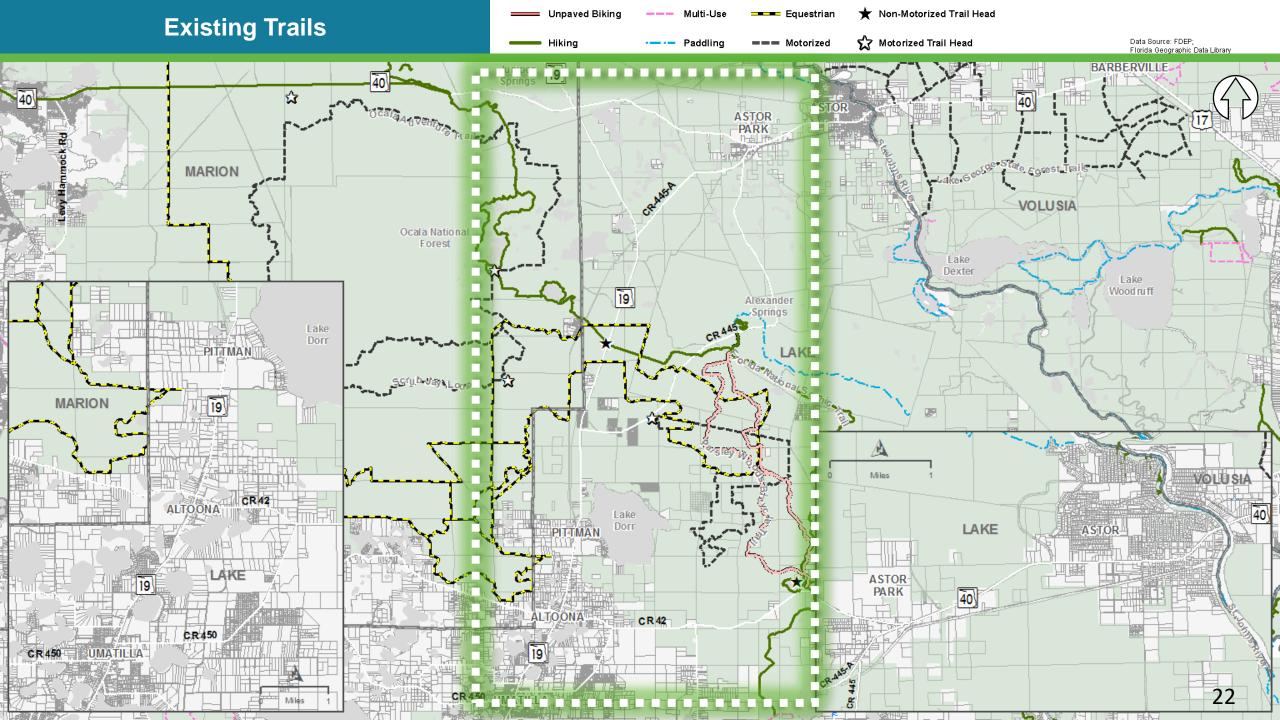


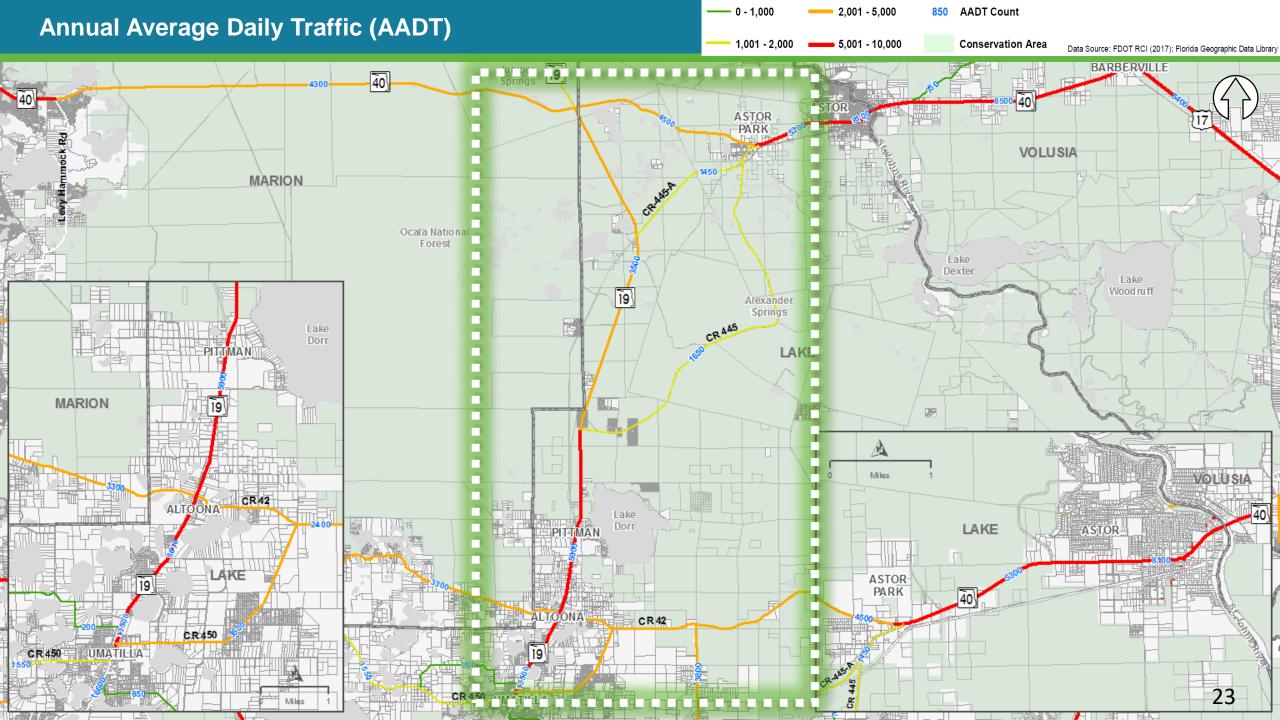


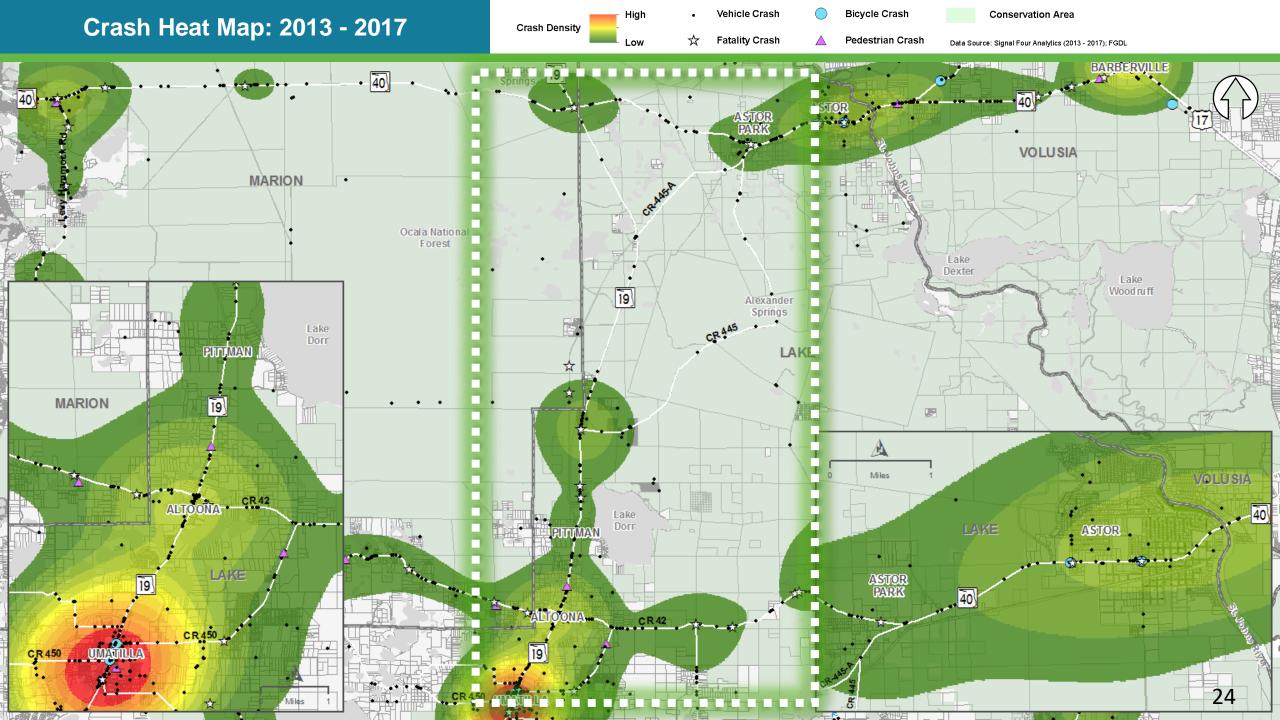


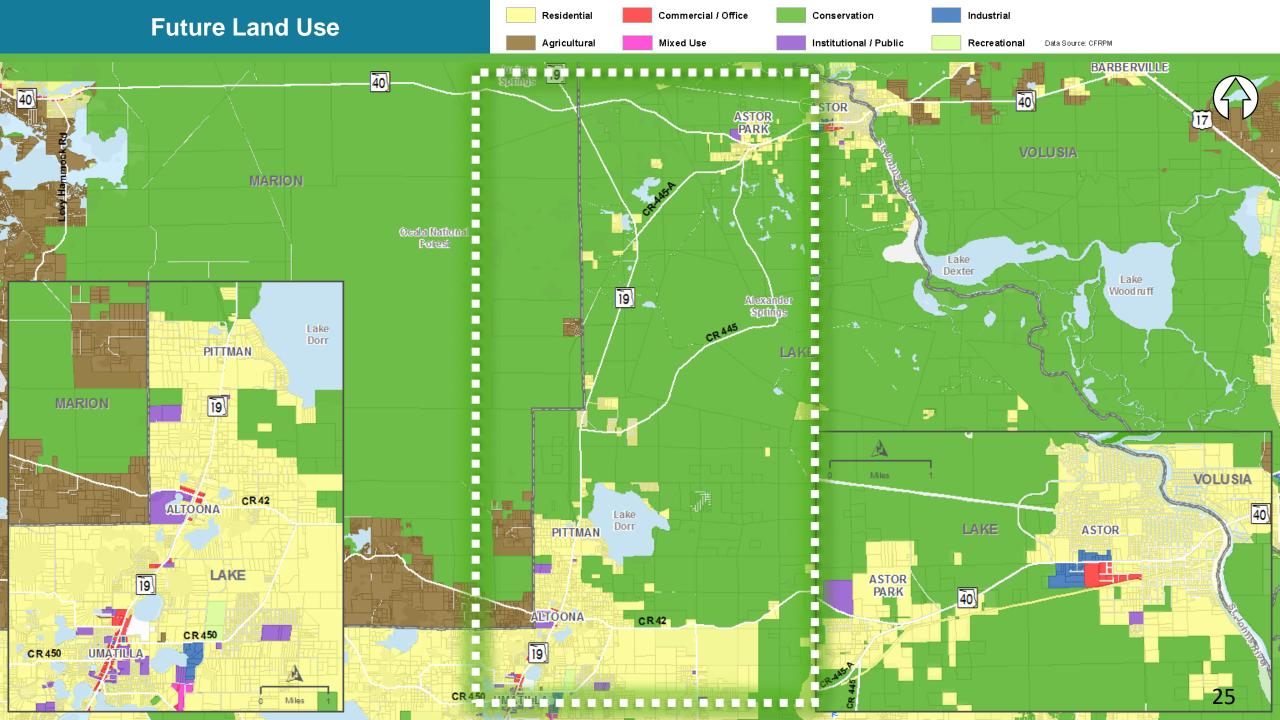
### **Study Area Aerial Map**

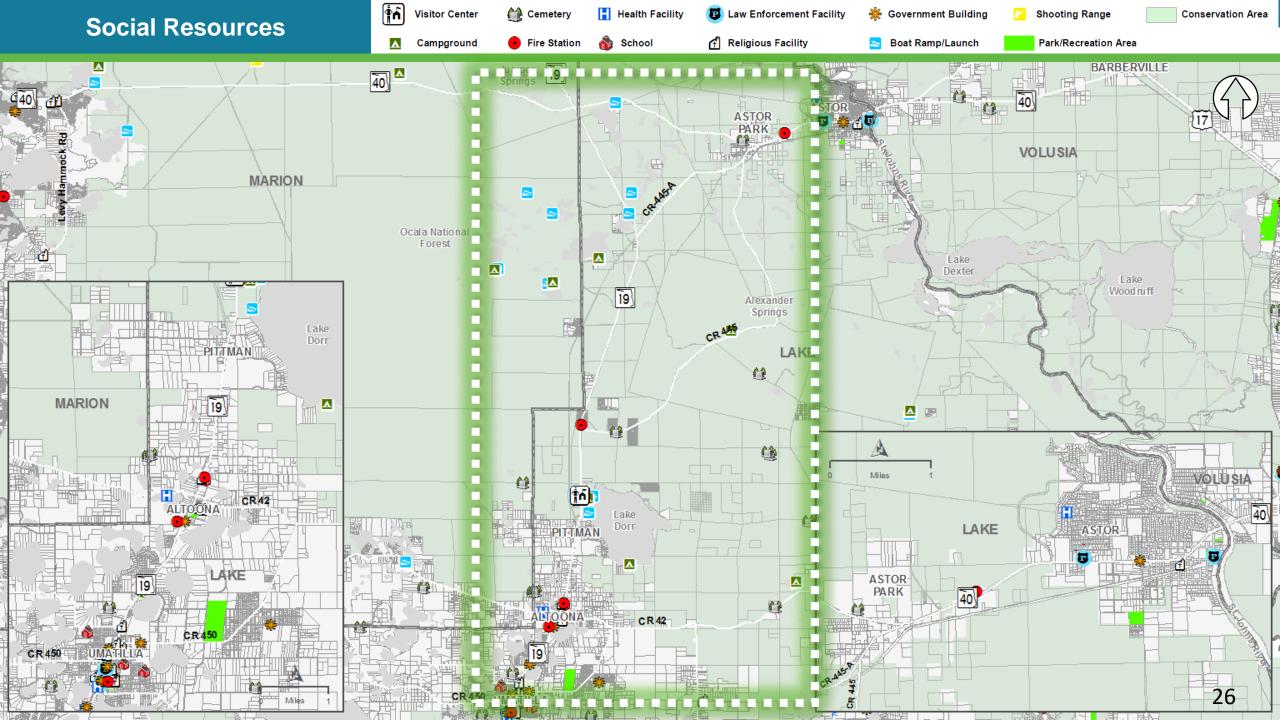


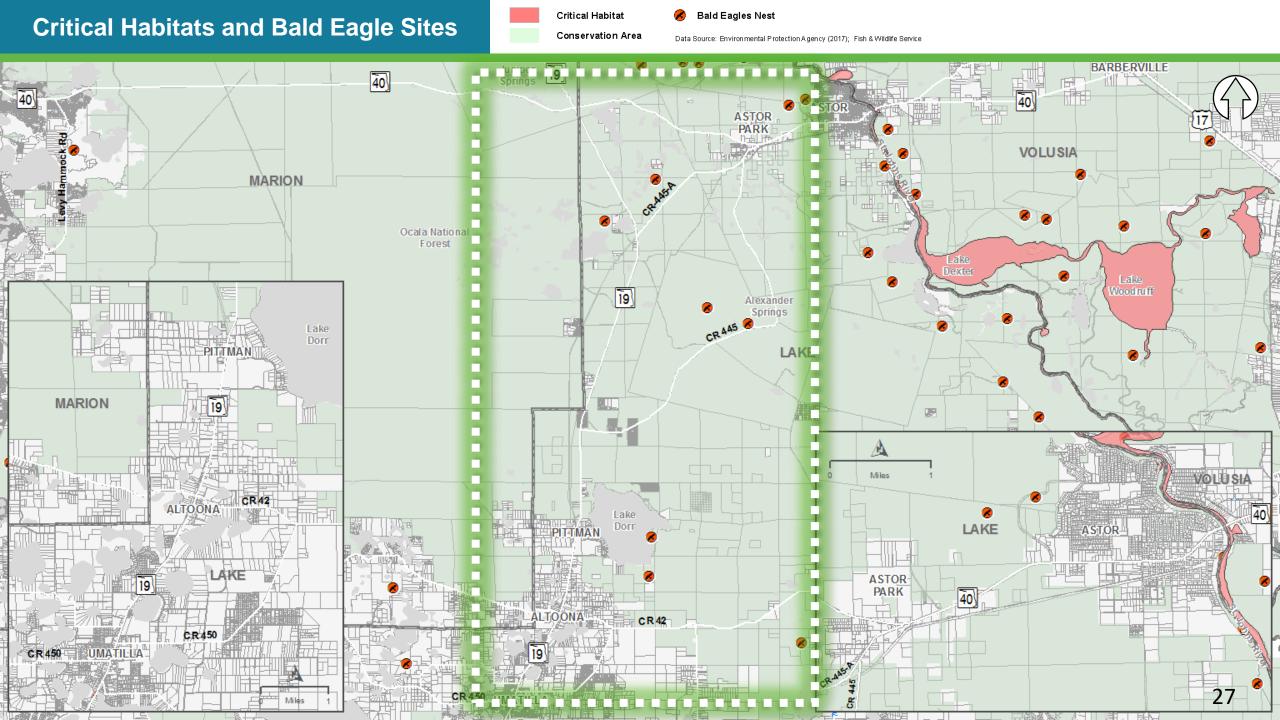


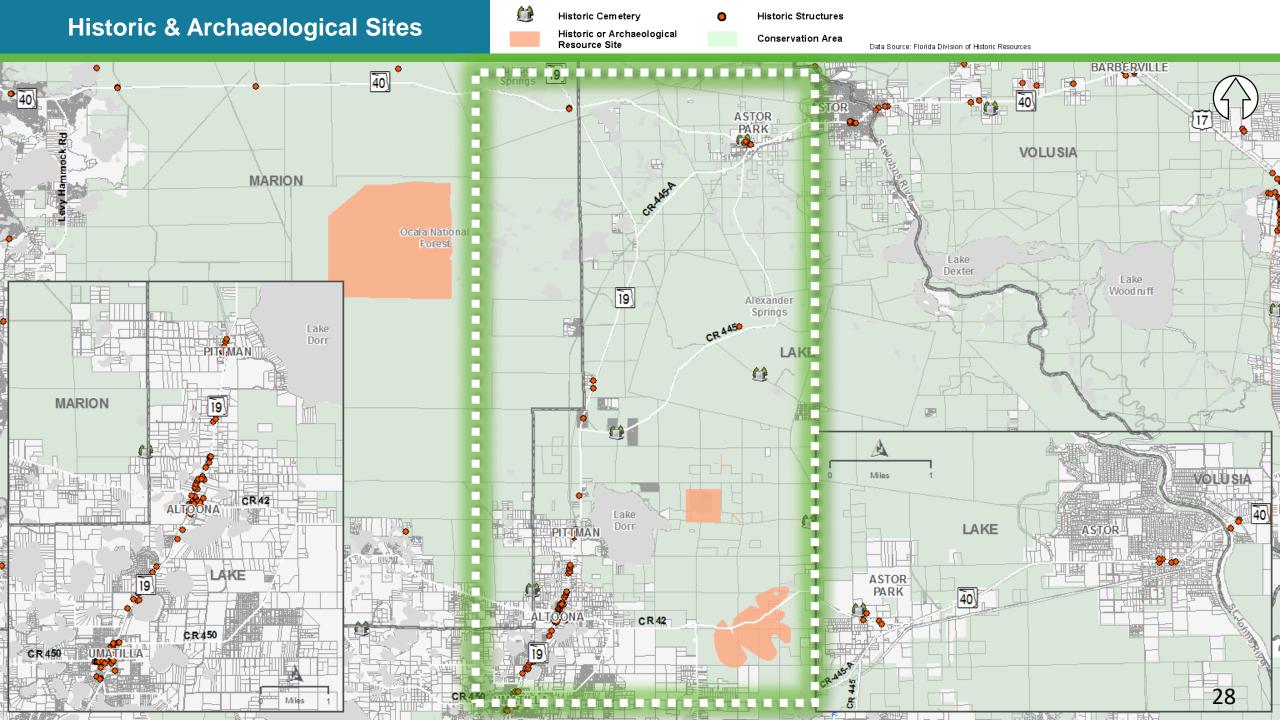


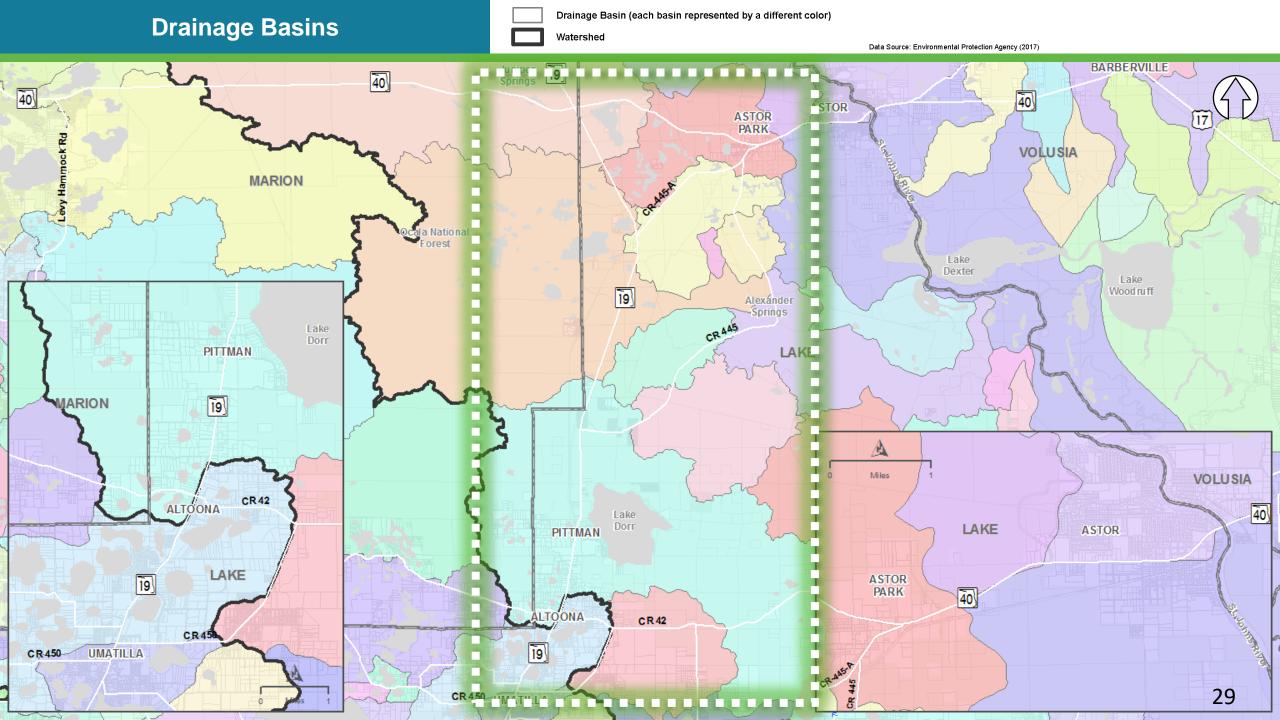


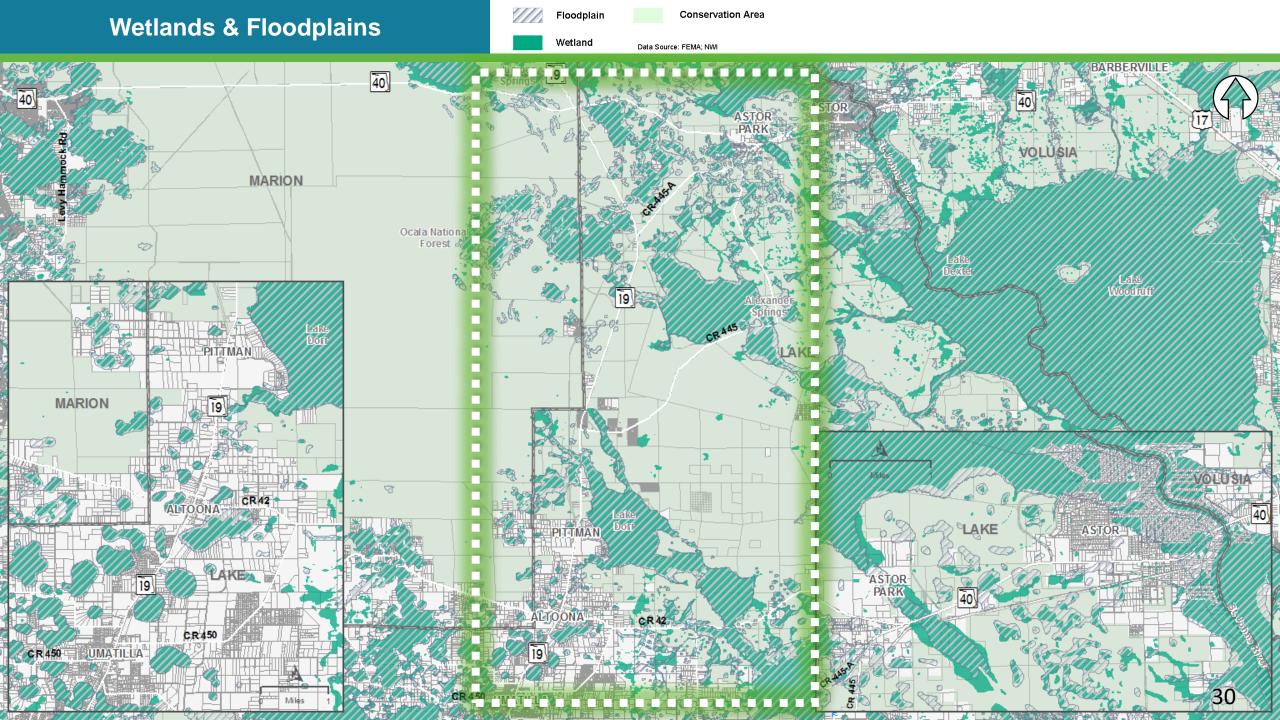












### S.R. 19 Corridor Demographics



290 POPULATION

51
MEDIAN AGE

119
HOUSEHOLDS

85%
HIGH SCHOOL
GRADUATE OR HIGHER

\$47,551
MEDIAN HOUSEHOLD INCOME

20%
POPULATION BELOW
POVERTY LEVEL

14.3%
HOUSEHOLDS WITH
NO VEHICLE

# **Limited Transportation Options**









## **PVT Input**



 What issues should the project team be aware of?

 How can the project team engage the community better?

 Should any other key stakeholders be represented on the PVT?





# **Logo Option 1**







1B Font Choice 2 Color Choice 2



Font Choice 3
Color Choice 3



# **Logo Option 2**



**2A**Font Choice I
Color Choice I



2B Font Choice 2 Color Choice 2



2C Font Choice 3 Color Choice 3



### **Logo Option 3**



3A
Font Choice I
Color Choice I



**3B**Font Choice 2
Color Choice 2



3C

Font Choice 3

Color Choice 3

Tree Choice 2



### What is your preferred project logo?



### **LOGO OPTION 1**

### **LOGO OPTION 2**

### **LOGO OPTION 3**











1B

Font Choice 2 Color Choice 2



2B Font Choice 2 Color Choice 2



3B

Font Choice 2 Color Choice 2



1C

Font Choice 3 Color Choice 3







3C

Font Choice 3 Color Choice 3 Tree Choice 2



### Contact Us!

# Judy Pizzo, MSURP

Planning Project Manager
Planning & Corridor Development
FDOT District Five
Judy.Pizzo@dot.state.fl.us
(386) 943 - 5167

# Jeff Arms, PE, AICP, PMP

Consultant Project Manager Planning, PD&E, Transit HDR Jeff.Arms@hdrinc.com (407) 420 - 4249



### **Questions/Comments?**